Appendix E



Botanical Surveys





Botanical Survey – Honua'ula



BOTANICAL SURVEY OF HONUA'ULA (WAILEA 670), KĪHEI, MAUI

PREPARED FOR

Honua'ula Partners, LLC 381 Huku Li'i Place, Suite 202 Kihei, Maul 96753

PREPARED BY

SWCA Environmental Consultants 201 Merchant St, Suite 2310 Honolulu, HI. 96813

August 2008 Updated January 2010

Table of Contents

1.1 Objectives	1.3 Physical Setting	2.1 Field Surveys	3.1 Vegetation 3.1.1 Klawe-Buffelgrass Grassland 3.1.2 Guich Vegetation 3.1.3 Mixed Klawe-Willwill Shrubland 3.1.5 Endangered, Threatened, and Candidate Endangered Species of Plants 3.4 GIS Density Analysis 3.5 Are Free Survey 3.5 Are Free Survey 3.6 Disciplants	4.1 Comparison to Adjacent Hawaiian Dry Forests and Conservation Efforts	APPENDIX A: CHECKLIST OF PLANTS REPORTED FROM HONUA'ULA APPENDIX B: SPECKES ACCOUNTS OF SELECTED NATIVE PLANTS AT HONUA'ULA	List of Tables	Table 1. Native plants reported from the Property arranged in order of their relative importance by project botanists	List of Figures	Figure 1. Aerial photograph of the Property Figure 2. Geological map of southeast Maul. Figure 2. Hawali GAP analysis map of southeast Maul. Figure 4. Grid and transect map used in vegetation sampling protocol. Figure 5. Dominant vegetation types within the Property. Vegetation types within the Property. Vegetation types within the Property. Vegetation types within the Property. Vegetation types within the Property. Vegetation types within the Property. Vegetation types within the Property. Vegetation types within the Property. Vegetation types within the Property. Vegetation types within the Property. Vegetation types within the Property. Vegetation types within the Property. Vegetation types within the Property. Vegetation types within the Property.
----------------	----------------------	-------------------	--	--	--	----------------	---	-----------------	---

Botanical Survey of Honua'ula / Wallea 670, Kihel, Maul

Figure 10. An east-northeasterly aerial view of the remnant native <i>kiawe-wiliwili</i> shrubland within and adjacent to the southern and southeastern boundaries of Honua'ula, on Makena Resort and Ulupalakua Ranch lands, respectively
Olal. Figure 12. An easterly aerial view of dense remnant kiawe-wiliwili shrublands surrounding the Makena Sewage Treatment Facility.

SWCA Environmental Consultants

SWCA Environmental Consultants

Botanical Survey of Honua'ula / Wallea 670, Kihei, Maui

1.0 INTRODUCTION

1.1 Objectives

SWCA Environmental Consultants (SWCA) was tasked to conduct a botanical survey within the 211 ha (670 ac) thorului all (Wallea 507) Property (interinafter referred to as the "Property) in KRIel, Maul. The objectives of the survey were to: 1) describe the vegetation on the Property; 2) document all the plant species found on the Property; and 3) identify and map the location(\$) of native plants. This report documents the results of the botanical survey, offers conservation management recommendations, and provides mitigation alternatives to address the Phase I project district zoning conditions promulgated by the Maul County Council. The survey also supports the Environmental Impact Statement (EIS) being prepared for the project by PBR Hawaii, Inc. in accordance with Chapter 343 Hawaii Revised Statutes (HRS). A companion document addressing wildlife and plant-related wildlife issues was prepared by SWCA and is submitted under separate cover (SWCA 20099). Further documentation will detail the conservation and stewardship plan for the Native Plant Preservation Area and an animal management plan as required by the Maul County Council (SWCA 2009b).

Botanical surveys conducted in support of EIS and environmental assessments (EA) under HRS Chapter 343 are typically qualitative descriptions of vegetation and lists of species observed during brief pedestrian surveys. They are characteristically limited to a single survey rather than repeated seasonal assessments, and rarely the result of rigorous, quantitative research. In the past, greater emphasis was placed upon individual species than the ecosystems in which they occurred. To better address concerns raised by the Maui County Council and members of the public over the presence of native plants within the southern portion of the Property, SWCA set possible understanding of vegetation types and plant species present within the Property.


1.2 Project Summary


Honua'ula is a planned mixed-residential community encompassing a rectangular area of 271 ha (670 ac) east of, and adjacent to, the existing Wailea Resort In Kihel, Maui. It is bounded by the Maui Maedows subdivision to the north, the Makena golf course to the south, the Wallea golf course to the west, and the 'Ulupalakta Ranch to the east (Figure 1). An EIS was first published for the development (then known as Wallea 670) in 1988 (PBR Hawail 1988). Project district zoning was approved for the entire 271 ha in 1993, and approximately 170 ha (420 ac) was approved for the entire 271 ha in 1993, and approximately 170 ha (420 ac) was approved for golf course development and accessory uses. The following year, the State Land project has had several owners.

After six years of project revisions by the present owner to accommodate community concerns, the Maui County Council approved Phase I conditional Project District Zoning for 271 ha allowing for residential, limited commercial, golf course, and open space zoning. With this approval, the Maui County Council issued several conditions regarding the conservation of natural resources. Their conditions included the creation of a Native Plant Preservation Area and stewardship plan for the propagation of native dry land forest plants within the Property. The conservation and stewardship plan (SWCA 2009b) incorporates findings, conclusions, and recommendations of this report prepared by SWCA on the wildlife resources of the Property.

1.3 Physical Setting

Approximately 200 ha (495 ac) of land in the northern three-quarters of the Honua'ula Property within the Peeahu anupu'a consists of older lava flows of the Kula Volcanic Series (Figure 2). Older Kula lavas range in age from 140,000 to 950,000 years old, while younger Kula lavas in the central portion of the parcel may be between 13,000 and 30,000 years old (USGS). Weathering of lavas led to the formation of a thin layer of soil over the northern portion. About 70 ha (173 ac) of younger Hana Volcanic Series flows within the Palauea alupua'a make up the southern quarter of the Property. The southern lava flows are estimated to be between 5,000 and 13,000 years old (Figure 2) and have not undergone extensive weathering.





This area is characterized by an extremely rough surface composed of broken 'a'ā lava blocks called clinker with little or no soil accumulation (PBR Hawaii 1988). The terrain slopes gently at about 12% in an east to west direction across the Property. Steeply sloping ridges and gulches dissect the parcel, particularly in the north. The soils and lavas covering the Property, and the drained gulches that run across the land, strongly influence the nature of the vegetation that money there

1.4 Literature Review

At one time, Rock (1913) suggested that lowland dry and mesic forests in Hawai'i had more native tree species than any other area in the state. Since then, however, native lowland dry forests have been degraded by non-native herbivores and invaded by alien shrubs and grasses (Wagner, et al. 1999). True native dry forests are acknowledged to be the rarest native plant community within the main Hawaiian Islands (Bruegaman 1995) and the nation (Noss and Peters 1995). Bruegaman (1996) and the nation (Noss and Peters 1995). Bruegaman (1996) and Cabin et al. (2000a, 2000b) summarized the causative factors of this loss citing pre-contact fire and deforestation, non-native unguilate grazing, alien species invasions, and conversion of forests for agricultural, urban, and military uses.

During the Second World War, the military used lands in Kihel for training and maneuvers (P. Erdman, Ulupalakua Ranch, pers. comm.). Activities within and adjacent to the Property Included a Navy Underwater Demolition Team (UDT) training base at Kamaole, an Army camp at Makena, and amphibious assault training exercises by the Marine Corps. Jeep roads were buildozed inland and cross-country movement by armored whiches and troops were conducted. Following 1945, the area was returned to open pasture. Periodic buildozing of the highway easement connecting Kinel to Vilupalakua by the State of Hawaii, grazing pressure from axis deer (Axis axis) and feral goats (Capra hircus), and unauthorized kiawe (Prosopis pailida) logging have caused further

Char and Linney (1988) conducted the first botanical survey within the Property area. They observed 122 plant species in three distinct vegetation types: Khave (Prosopis pallidal)Pulfegrass (Cenchus ciliaris) pasturelands, guily vegetation, and scrub vegetation. Twenty-one of the 132 plant species they observed are native to Hawaii. The remaining 111 are non-native species. They found no threatened or endangered plant species within the Property. However, they dentified one candidate species, "Bwikwiki (Canavaila pubescens), and several uncommon native species on the site including nehe (Lipochaeta nockil), "anunu vine (Sicyos hispidus), maiaplio (Capparis sandwichiana), and kolomona (Senna gaudichaudii). Char and Linney (1988) recommended that a small area in the southwestern corner of the Property where they found "Swikiwiki (C. pubescens) and representatives of other uncommon native plants be left intact. However, sometime prior to 1996, unknown persons buildozed the area and the plants were lost.

The nehe plants (Lipochaeta rockii) reported from the Property have a distinct leaf shape (A.C. Medeiros, USGS, pers. comm.); however, the current Manual of Flowering Plants of Hawaii (Wagner et al. 1999) did not find sufficient scientific evidence to recognize it as a distinct variety or subspecies. Herbst (Blatop Museum, pers. comm.) suggested that it might easily hybridize with other plants of the same species.

Recently, Altenberg (2007) drew attention to the southern portion of the Property which he claimed to be among the best examples of a remnant native lowland dry forest remaining on Maul. He suggested that Honarulaw contains most of the 3"d largest contiguous area of williwill (Erythrina sandwicensis) habitat on Maul, approximately 11d acres in the southern 1/6 of the property' (Altenberg 2007). Altenberg recommended that an area of approximately 45 ha (110 acr) be preserved for lits ecological significance. He found 20 native plant species (including 12 endemic species) concentrated in the southern one third of the Property. Four of the native species to observed - pua Rala (Argemone glauca), alena (Bershavia herbstl), 'skoko (Charnaceyse celastroides var. Iorifolia), and 'shunu (Sicyos pachycarpus) - had not been reported by Char and Linney (1988) or Char (1993, 2004). Char and Linney (1988) or Char (1993, 2004). Char and Linney (1988) or Char (1993, 2004) reported five species within the Property that were not found by Altenberg (2007): maidenhair fem (Adiantum capilius-veneris), pellaca (Pellaca ternifolia), kakonakona (Panicum mareiranum (poppolo) and alena (Boorhavia repens).

*

SWCA Environmental Consultants

SWCA Environmental Consultants

Botanical Survey of Honua'ula / Wallea 670, Kihel, Maul

Gagne and Cuddihy (1999) noted that native dry forest communities occur on all of the main islands at 300-1,500 m (984-4,921 ft) in elevation, especially on leward aspects or in the rain shadows of mountains. Precipitation is between 500-2,000 mm (17-79 in) annually, and is usually concentrated between November and March. Gagne and Cuddihy (1999) noted that lowland dry forests usually. Strade linto lowland dry grasslands or shrub lands below 300 m elevation... The semi-ard Honua'ula Property lies between 90-245 m (295-804 ft) elevation, and elevation mountain than bench of the Property may be described more accurately as a highly disturbed, remnant native coastal dry shrubland (sensus Gagne and Cuddihy 1999) in whitch williwill (Erythrina sandwicensis) thas become a common inhabitant. Medeiros (USGS, pers. comm.) suggested that mature williwill (Erythrina sandwicensis) trees may be found throughout southeastem Maui, often in abundance and greater densities than those encountered in the Property. Altenberg (2007) identified eight williwill (E. sandwicensis) forests, in southeast Maui including Kanaio, Pu'u o Kali, Honua'ula / Wailee 670, Makena, La Perroise, Kaupo, Lualailua, and Walkapu.

The recent US Geological Survey GAP Analysis Program (Figure 3) maps classified landcover within the Property as largely "XI: open klawe forest and shrubland (silen grasses)" "YI: uncharacterized open-sparse vegetation", with small patches of "XG: allen grassland" and "XI: allen forest". Price et al. (2007) recently developed methods using bioclimatic data to map habita quality for and range of two widespread plant species including williwill (Erythrina sandwicensis) and two rare plant species throughout the Hawaiian Islands. The area encompassed by the Property appears on these maps as 'medium' to 'low' habitat quality for williwill (E. sandwicensis) (Price et al. 2007). However, numerous areas in southeastern Mauli characteristics on the maps prepared by Price et al (2007).

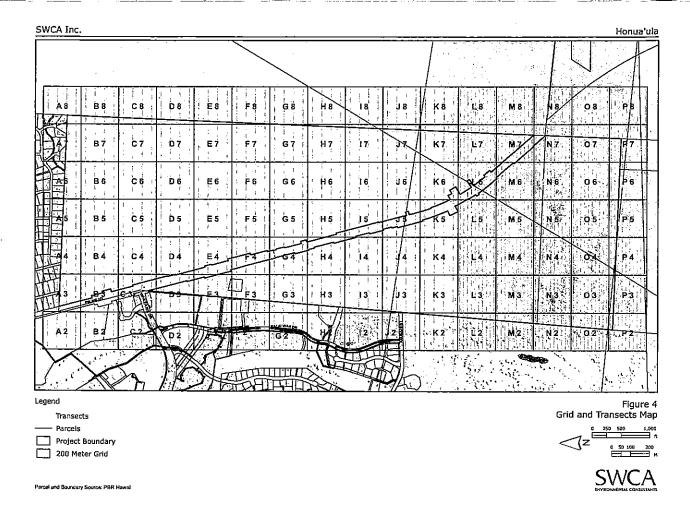
2.0 METHODS

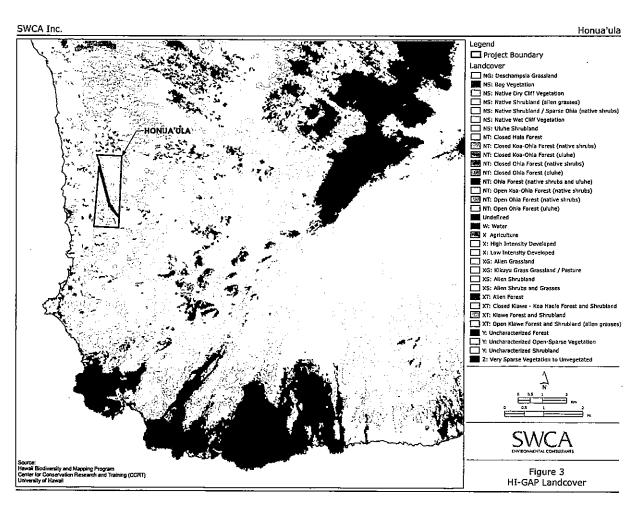
Spatially explicit information on the composition and structure of plant communities within the Property is needed to meet the survey objectives, especially if data are to be used to make conservation, management and long-term monitoring and ecological research recommendations for the Property. However, the relatively small Property and the nature of the understory vegetation prevent the effective application of remote sensing technologies typically used in vegetation mapping. Therefore, SWCA botanists developed a sampling method to meet all three study objectives. High resolution field sampling techniques were designed based upon previous reconnaissance surveys conducted by SWCA, cooperating government, and other scientists on March 6-8, 13-15, 24-26, 2006; January 4-5, February 24-26, and October 18, 2007.

2.1 Field Surveys

A modified one-dimensional line transect method of plot-less sampling (Barbour et al. 1987) was enraployed by SWCA botanists across the entire Property. Linear transects were established at regular 20 m (65.6 ft) intervals across the remnant mixed *Klawe-willwill* shrubland in the southern portion of the Property, and at regular 30 m (1.64 ft) intervals across the entire northern portion of the Property (Figure 4). Transects in the northern portion of the Property were placed 50 m apart becauses, compared to the southern rugged 'v'a lava flow with scrub vegetation, the northern 200 ha (495 acres) of Property is open pastureland and is known to harbor fewer native plant species (Char and Linney, 1988 and Altenberg 2007). The advantages of plot-less sampling are: 1) a sample plot does not need to be established, saving time; and 2) elimination of sweep the entire project site to record more native plants than would have been found through sample plots and/or quadrats.

Transects were pre-established on an 800 x 1200 m (0.5 x 0.75 mi) map-overlay with ARC GIS software developed by Environmental Science Research Institute (ESRI), and pre-loaded into Trimble GeoXT (Pocket PC) Global Postitioning System (GPS) units with Terrasync 2.4 GPS coftware. Field surveys for this study were conducted within the southern 70 ha (173 acres) of scrub vegetation on March 8-10, 2008 and March 29-31, 2008, by botanists Shahin Ansari, Ph.D., Maya LeGrande, M.S., Ane Bakutis, M.S., Hina Kneuble, M.S., Talia Portner, 8.S., Tiffany Thair, (M.S. candidate), and GIS Analyst Ryan Taira, 8.A.





Botanical Survey of Honua'ula / Wallea 670, Kihel, Mauf

The northern portion of the Property was surveyed by the team on May 27- 59, 2008. Three two-person teams concurrently walked abreast along adjacent transects. Each team was responsible for locating and mapping native plants 10 m (33 ft) on either side of each transect. At each plant feature, 10 to 15 data points were collected and averaged to produce a single GPS point. GPS data was collected along transects using Wide Area Augmentation System (WAAS) for real time differential GPS (DGPS). At the end of each transect, the botanists moved to adjacent transects to continue their search until all transects were surveyed. Mapping was conducted at an approximate rate of 0.4 km fir (0.25 miles) hy. Surveys commenced at the southeastern corner of the Property (grid P8) and proceeded to the south-west comer (grid P2; Figure 4). The entire length of each transect was surveyed, totaling 78,500 m (48.7 ml) across the Property.

A single GPS point was collected at the center of each discrete patch of vines, herbaceous and small sirub species. Herbs, sirubs, and vines less than 15 cm (6 Inch) tail that were not flowering or fruiting were considered seedlings. For each patch, the botanists documented the phenology, number of individuals (seedlings and adults), aerial diameter of the patch (m), presencef absence of signs of herbivory (such as chewed leaves or stems, scraping of the leaf surface), damage (broken off branches) and/or disasses (willing, yellowing of the whole or part of the plant). If patches were very large (> 5 m² or 54 ft²), a GPS point was collected every 5 m². Where multiple willwill trees (E. sandwicensis) were found with overlapping canoples, a single GPS point was collected at the approximate cener of the grow of trees. Botanists also nated the aerial canopy diameter and the number of seedlings) juveniles and adult plants within a grove. Large tree species with trunks less than 15 cm (6 inch) in diameter were regarded as juveniles.

Hoary abutilon (Abutilon incanum), koali awahia (Ipomoea indica), 'ilima (Sida fallax), popolo (Solanum americanum), 'ilie'e (Plumbago zeylanica), alena (Boerhavia spp.), and 'uhaloa (Watheria indica) were abuundant and widespread indigenous (Versus endemic) species common throughout the southern 'a'is lava flow. Therefore, individuals of these species were not mapped. This is consistent with the methods of Altenberg (2007).

2.2 Mapping and Data Analysis

GPS field data was post-processed with GPS Pathfinder Office software and used to differentially correct to a Continuously Operating Reference Station (CORS). Most features were accurate to sub-meter precision. Data was exported in ESRI ArcGIS to shape file format in NAD 83 (Cors 96) UTM Zone 4 meters using WGS 84 to NAD 83_4 transformation. ESRI ArcView 9.2 software was used for digital mapping.

To better visualize the distribution of native plant species, a graduated circle map was created showing the distribution of all species based on the number of plants mapped at each location (GPS point). Circles of different color represent different species, the size of the circle reflects the number of individuals mapped at each location and assigned to one of six count classes; 1-5, 6-10, 11-15, 16-25, 26-60, and 61-110 individuals. While the graduated circle map is informative, a more effective way to find the greatest concentration of the native plant resources is to map the densities of each species.

Vegetation density maps were created using kernel density which is based on the quadratic kernel function described in Silverman (1986). The 26 native species known to occur in the Property were arranged in order of their relative importance by the project botanists and only the top eight endemic and indigenous plant species that are uncommon within the Property and elsewhere in the State were included in the GIS density analysis (Table 1). Density of these selected eight native plant species was evaluated as a means of identifying suitable boundaries for a Native Plant Preservation Area within a portion of the Property based upon their greatest concentration.

Using the ArcVlew GIS Spatial Analyst extension, SWCA converted species count classes of the elight species to density (number of species/acre) classes. These resulting density maps allow comparison of native plants on the same spatial scale. However, density maps for these species varied greatly from 0-57 plants per acre for williwil (Srythrina sandwicensis) to 0-1 plant per acre for 'awiklwiki (Canavalia pubescens). Therefore, the maps were further standardized by reclassifying the densities for the species to a common scale where nine (9) represented the highest density for each species and one (1) represented lowest. The reclassified density maps

SWCA Environmental Consultants

tal Survey of Honushila / Walles 670, Xthei, Marri

were then overlaid with a percent weight assigned to each. Each species was assigned a different weight by the project botanists based on their relative botanical importance throughout the State and Property (Table 2). The density maps and the overlay analysis were developed using 100 m (238 ft) resolution to define specific and contiguous preservation areas that protect the greatest concentration of rare native plant species within the Property.

Table 1. Native plants reported from the Property arranged in order of their relative importance by project botanists. Group 1 = endemic (E) and indigenous (I) plants uncommon within the Property as well as elsewhere in the State, and/or of significance to life stages of the endangered Blackburn sphinx moth (Manduca blackburn); Group 2 = relatively common endemic species throughout Hawaii, Group 3 = relatively common native (indigenous) species throughout Hawaii.

Species	Status	Hawailan Name	Family
GROUP 1			
Lipochaeta rockii	ш	nehe	Asteraceae
Canavalia pubescens	ш	nuned	Fabaceae
Erythrina sandwicensis	ш	wiliwili	Fabaceae
Capparis sandwichiana	ш	maiapilo	Capparaceae
Senna gaudichaudii	н	kolomona	Fabaceae
Sicyos hispidus	ш	,ฐมณมก	Cucurbitaceae
Sicyos pachycarpus	ш	, annua,	Cucurbitaceae
Chamaesyce celastroides var. lorifolia*	ш	akoko	Euphorblaceae
Argemone glauca	ш	pua kala	Papaveraceae
GROUP 2			
Myoporum sandwicense	ш	naio	Myoporaceae
Panicum torridum	ш	kakonakona	Poaceae
Heteropogon contortus	ш	pili	Poaceae
Ipomoea tuboides	w	ipomea	Convolvulaceae
Boerhavia herbstii	ш	alena	Nyctaginaceae
Doryopteris decipiens	w	іма іма	Adiantaceae
Plumbago zeylanica	ш	'ilie'e	Plumbaginaceae
GROUP 3			
Dodonaea viscosa	I	l'ile'e'	Sapindaceae
Sida fallax	ı	'ilima	Maivaceae
Boerhavia spp.**	H	alena	Nyctaginaceae
Abutilon incanum		hoary abutilon	Maívaceae
Ipomoea indica	-	koali awahia	Convolvuíaceae
Waltheria indica	-	uhaloa	Sterculiaceae
Pellaea ternifolia	_	pellaea	Adiantaceae
Adiantum capillus-veneris	L	maidenhair fern	Pteridaceae
Solanum americanum I popolo Solanaceae	-	popolo	Solanaceae
sipale strated aboto was found within the Da	C at Amount	Olf houses the chan	the formed to be done

Solanum americanum
**A single stunted aktow was found within the Property in 2006; however, the plant was found to be dead in the late summer of 2007, and was not found at all during the 2008 surveys. Therefore, it is not considered in further plant density analysis for the purpose of defining boundaries of the native plant preserve.
** Two indigenous species of Boerhavia (repens and acutifolia) were reported within the Property during the SWCA surveys. Char and Linney (1988) and Char (1993, 2004) also found 8. repens within the Property.

2.3 Regional Assessment of Wiliwili Abundance

A low-alkitude qualitative aerial survey of southeast Maui was conducted by biologists Robert Kinzle, Ph.D., John Ford, M.S., and GIS Analyst Ryan Taira, B.A. on July 11, 2008 to identify and photograph other areas where wiliwili (Erythrina sandvicensis) is common. During summer months, wiliwili (E. sandwicensis) trees drop their leaves and are easy to identify from the air. The aerial survey began at Kahului International Airport and extended along the Kihei coast over undeveloped lands between 300-450 m (980-1500 ft) elevation toward the southeast to Lualailua, at altitudes ranging from 15-150 m (50-500 ft) above ground level (AGL).

Botanical Survey of Honua'ula / Wallea 670, Kihei, Maul

Still photos and videos of wiliwili (E. sandwicensis) were collected with a SONY DCR-SR100 digital video camera with a Carl Zeiss® Vario-Sonnar® T lens. Still photos were also taken with a Pentax Optio W30 digital camera with a Pentax 6.3mm lens. Wiliwili (E. sandwicensis) trees within the Pu'u O Kail Preserve, Honua'ulia, adjacent 'Ulipalakua Ranch and Makena Resort lands, Makena State Park, lands east of Pu'u Olai, Ahihi-Kinau, Kanaio, and Lualailua were photographed.

Table 2. Percent weight assigned for the eight species selected for density analysis; based on their relative botanical importance throughout the State and the Honua'ula Project site.

Species	Common Name	Percent Weight
Lipochaeta rockii (E)	nehe	16
Canavalia pubescens (E)	nuned	15
Erythrina sandwicensis (E)	Willwill	14
Capparls sandwichiana (E)	maiapilo	13
Senna gaudichaudii (I)	kolomona	12
Sicyos hispidus (E)	nunue,	11
Sicyos pachycarpus (E)	'ānunu	10
Argemone glauca (E)	pua kala	6

3.0 RESULTS

was reported by Char and Linney (1988); however, it is not included in Appendix A because the species level was never determined and no known collections were made by Char and Linney (1988). All the native plant species described from the Property are known to occur elsewhere on Maui and the main Hawaiian Islands. Only the unique leaf form of Rock's neble (Lipochaeta rockil) appears to be limited to the Property. Table 3 illustrates the occurrence of adult and seedling A complete list of all plants found within the site Is provided in Appendix A. Portulaca sp. nov native plants within the Property.

Table 3. A comparison of the number of native plants and seedlings observed within the entire Honua'ula Property and the remnant mixed Klawe-willwill shrubland in the southern portion of the Property. Prop = entire Honua'ula Property, KW=k awe-willwill shrubland.

Species (Hawaiian name)	N L P	Number of Points	Numb	Number of Seedlings	Number of Adults	er of ilts	Total Numbers Observed	al bers rved
	ΚM	Prop	ΚM	Prop	ΚM	Prop	¥	Prop
Argemone glauca (pua kala)	26	26	247	247	165	165	412	412
Canavalia pubescens ('àwikiwiki)	Ŋ	Ŋ	0	0	מו	5	ιΩ	Ŋ
Capparis sandwichlana (maiapilo)	311	312	14	14	548	549	562	563
Dodonea viscosa ('a'ali'i)	7	7	0	0	16	16	16	16
Doryopteris decipiens ('iwa'iwa)	7	14	0	~	^	52	7	52
Erythrina sandwicensis (wiliwili)	546	269	334	341	2105	2137	2439	2478
Heteropogon contortus (pili)	0	99	0	384	0	1109	0	1493
Ipomoea tuboides (ipomea)	Ŋ	S	0	0	Ŋ	S	5	Ŋ
Lipochaeta rockil (nehe)	24	24	29	92	45	45	101	101
Myoporum sandwicense (nalo)	17	17	0	0	23	21	77	21
Senna gaudichaudii (kolomona)	28	32	-1	Ŋ	36	38	37	43
Sicyos hispidus ('ānunu)	48	4	Ŋ	'n	107	108	112	113
Sicyos pachycarpus ('ānunu)	101	102	313	313	289	290	602	603

3.1 Vegetation

Similar to the vegetation categories described by Char and Linney (1988), SWCA found three distinct vegetation types within the Property (see Figure 5). Each of these is described in the following paragraphs. Figure 6 illustrates the percent of introduced and native plants reported from each of the three predominant vegetation types.

Legend Figure 5 Project Boundary Vegetation Types Vegetation Types Kiawe-buffel Grass Grassland Kiawe-wiliwiii Shrubland **Gulch Vegetation** Boundary Source: PBR Hawai Aerial Source: Microsoft 2009

2

Botanical Survey of Honua'ula / Wallea 670, Kihel, Maul

3.1.1 Kiawe-Buffelgrass Grassland

About 75% of the northern portion of the project parcel is characterized by an extensive grassiand comprised primarily of klawe (Prosopis pailida) and buffelgrass (Cenchrus ciliaris). There is scattered evidence that trespassers may be logging klawe (P. pailida) trees for charcoal in this area. Guinea grass (Urochia maxima), natal redtop (Rhynchekytrum repens), and sour grass (Digitaria insularis) are also scattered throughout the northern portion of the Property. Other plants found there include the invasive koa haole (Leucaena leucocephala), lantana lathyraides), partridge pea (Chamaecrista nictitans) and cow pea (Macroptillum lathyraides).

The area has been disturbed throughout by numerous jeep trails and unrestricted grazing by axis deer. Some open areas that appeared to be heavily grazed were devoid of buffeigrass (Cenchrus ciliaris), but contained the native shrubs 'lima (Sida Ailax) and hoary abutilon (Abutilon incanum), and the introduced golden crown beard (Verbeina encelioides).

3.1.2 Gulch Vegetation

The vast expanse of klawe-buffelgrass in the northern three quarters of the Property is bisected from east to wast by several guiches that carry flood waters to the sea figure 5). These intermittent guiches vary in depth and are characterized by patches of exposed bedrock. The guiches are shaded by their step walls providing relatively cool and moist conditions. Three species of ferns including maldenhair fern (Adiantum capillus-veneris), sword fern (Nephrolepis multiflora), and the endemir 'iwa' wa fern (Doryopteris deciplens) were found in the shaded rocky outcrops and crevices within the guiches. Native Mil grass (Heteropogon contortus) was found in more open and sumy bocations. Other species found within the guiches include tree tobacco (Nicotana glauca), wilwill (Erythrina sandwicensis), lantana (Lantana camara), partridge pea (Chamanecrista nuctians), golden crownbeard (Verbesina encolloides), 'ilima (Sida fallax), hoary abuttlon (Abuttlon incamm), Koa haole (Leucaena leucocaphala), indigo (Indigofera suffruticosa), 'uhaloa (Waltheria indica) and llon's ear (Leonoris nepetificia).

3.1.3 Mixed Kiawe-Wiliwili Shrubland

Remnant mixed *klawe-willwili* shrubland was limited to the southern 'a'ā lava flow In the southern quarter of Property (Tiqure 2). Scattered groves of large-stature *willwili* (*Erythrina sandwicensis*) and *klawe* trees co-dominated the upper story. Native shrubs, such as 'ilina (*Sida fallax*) and maiapilo (*Capparis sandwichlana*), and the native vine 'anunt (*Sicyos pachycarpus*), were represented in the understory. Introduced shrubs, introduced grasses, and introduced vines and herbaceous species dominated the ground vegetation. Lantana (*Lantana canara*), found throughout the mixed *kinwe-willwili* shrubland, showed signs of dieback. Although abundant, the guinea grass (*Urochloa maxima*) found on the site was grazed to stubble, probably by axis deer.

3.2 Endangered, Threatened, and Candidate Endangered Species of Plants

No Federal or State of Hawai'l listed threatened, or endangered plant species were found in the Property. Over a period of time, Altenberg (2007) collected roughly 15 GPS points for *äwikiwiki* vines (*Canavalla pubescens*) within the *klawe-willimil* shruband during his hikes across the Honua'ula parcel. It is unknown how many of his GPS points represent duplicate occurrences of the same plant. The U.S. Fish and Wildlife Service (2009) reported "a few individuals at Palauea-Kelanou" individual the Property) based upon information received from Altenbrurg (2007) and Hank Oppenhelmer (Plant Extinction Prevention Program, pers. comm.) During this study, the project botanists found only five (5) individual '*äwikiwiki* (*C. pubescens*) plants on the Property. All '*äwikiwiki* (*C. pubescens*) were flowering and fruiting at the time of the survey; however, no seedlings were detected. The plants appeared to be healthy with no signs of damage or disease.

SWCA Environmental Consultants

Botanical Survey of Honua'ula / Wallea 670, Kihei, Maui




Figure 6. Percent of native and introduced plant species found in each of the three predominant vegetation types within the Property. Data is pooled across all plant species (n= 146) observed by Char and Llnney (1988), Altenberg (2007) and SWCA (this study). KB = Kiawe-bifelgrass grassland (n= 105, 9 natives and 96 introduced), MG = mixed gulch vegetation (n= 66, 11 natives and 55 introduced), KW = kiawe-williwill shrubland (n= 106, 26 natives and 80 introduced).

3.3 Distribution and Abundance of Native Plant Species

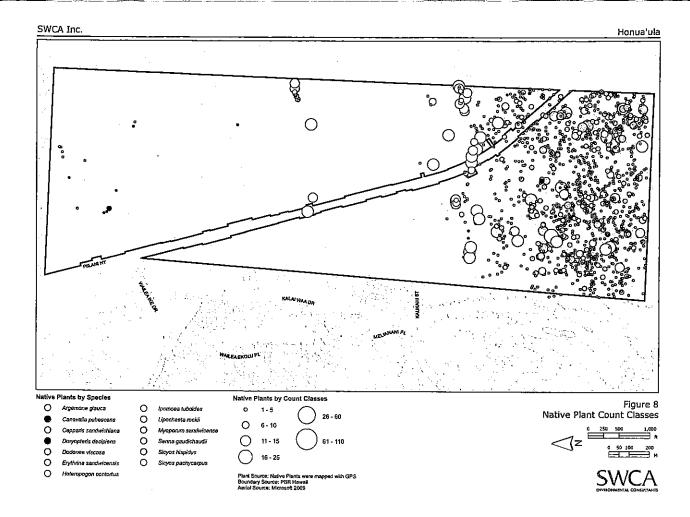
In all, 146 plant species have been identified within the Property, 26 of which are native, 14 of these endemic. The remaining 120 plant species are introduced non-native species. Of the 26 native species reported in previous surveys (Char and Linney 1988, Altenberg 2007), we found 21 during this study. We find an ot observe Panicum torridum, Boerhavia herbstif, Adiantum capillus-veneris, Chamaesyce celastroides and Pallaea ternifolia during our surveys. Figure 7 illustrates the location of native plants within the Property, and Figure 8 illustrates the distribution of native plants by count.


As previously mentioned, hoary abutilon (Abutilon incanum), koali awahia (Ipomoea Indica), ilime (Submosa (Stata Fallax), popolo (Solanum americanum), ilile (Plumbago zeylanica), alean (Boethavia) sapp.), and 'uhaloa (Waltheria Indica) were abundant and widespread throughout the kiawo-wiliwili shrubland, and therefore were not mapped since it was not feasible to collect GPS data for each individual plant. Asdide from these species and "Bwilkwilk (Canavalia pubescens), which is discussed above and at tength in Section 4.0, descriptions of the remaining native plants found on the Property appear below. Individual fact sheets, including photographs and alstribution maps, of the native plants mapped by SWCA are found in Appendix B in alphabetical order by species

SWCA botanists found 412 *pua kala (Argemone glauca)* in 26 locations within the Property, all of which were limited to the southern 'a'ā portion of the Property (Table 3, Figure 8). Most clusters averaged 16 Individuals, most of which were seedlings (60%). Clusters ranged from one to 39 mm² with the average being 4 m² (ra= 26 clusters). The majority of clusters occurred in the southwestern portion of the *kiawe-wiliwili* shrubland, usually in relatively open, sunny locations of the lava flow. All plants of this species we observed were flowering at the time of the surveys.

Maiapilo (Capparis sandwichiana) is a common shrub throughout the understory of the remnant mixed kiawe-wiliwili shrubland. We found 563 malapilo during the survey and all but one individual was located in the southern 'a'ă portion of the Property (Table 3, Figure 8). Most clusters ranged from one to five individuals; 11 were larger, consisting of six to 10 individuals.

13





Native Plant Points

These large clusters were found primarily in the southern portion of the *kiawe-wiliwili* shrubland. The aerial cover of the largest cluster was 531 m², others ranged from one to 314 m² (average cover of 17 m²). Several *maiabilo* clusters were flowering and fruiting, but the frequency of seedlings was low (2.5%). About 20% the plants showed mild to heavy signs of insect herbivory where the epidemnls (upper layer of the leaves) appeared to be scrapped away.

We observed 16 'a'all'! (Dodonaea viscosa) shrubs in seven locations, all limited to the southwestern corner of the *Klawe-williwil* shrubland (Figure 8). Six of the seven locations had one to one to four individuals while the largest cluster was comprised of six individuals. Average cover of 'a'all'! was about 26 m² where the aerial cover of two clusters were 79 m² each and the remaining five ranged from one to 20 m². One plant was observed fruiting and no seedlings were observed in the vicinity of the adult shrubs. All plants were healthy with no detectable signs of annage, disease, or herbivory.

Fifty-four 'iwa'iwa (Doryopteris decipiens) ferns were distributed at about 14 locations within the Property (Figure 8). Of these, only seven individuals were found within the kiawe-williwili shrubland; the others occurred in the drainage gulches within the northern portion of the Property. The number of individuals within a cluster ranged from one to 16, the majority of which were adults (95%). Some plants showed signs of dehydration; most plants in the largest cluster (16 individuals) were very dry. Aerial cover of the largest cluster was approximately 7 m² while the others ranged from one to 3 m². Willwill (Erythrina sandwicensis) was the most common native tree species in the southern 'a'ā lava flow (Table 3, Flgure 8). We mapped 2,476 individuals distributed throughout the Property. The majority (2439 individuals) were limited to the kiawe-willwills instubland in groves of various sizes. The largest groves (>15 individuals) tended to be located in the eastern portion of the kiawe-willwill shrubland. The number of adult willwill (E. sandwicensis) trees was greater (86%) than seedlings and juveniles (Table 3). Most willwill trees showed some form of damage, primarily from the Erythrina gall wasp (Quadristichus erythrinae Kim) and the seed eating bruchid beetle (Specularius Impressitinorax PIC). Additional information on the willwill (E. sandwicensis) within the Property can be found in Table 4.

Table 4. Number of willwill (Erythrina sandwicensis) groves on the project site. Grove size is categorized by the number of Individual trees in the grove. Range and average canopy cover is measured in m?.

Median Grove Canopy Cover (m²)	38.5	254.3	706.5	961.6	873.3
Mean Canopy Cover of the Grove (m²) (+/- 1 S.E.)	94.1	523.5	839.1	1453.9	1029.2
Range in Grove Canopy Cover (min-max) (m²)	0.8 - 1589.6	28.3 - 2862	12.6 - 706.5	314 - 2862	254.3 - 1962.5
Number of Groves	417	107	88	12	5
Number of Trees in Grove	1 to 5	6 to 10	11 to 15	16 to 25	26 to 60

Pili grass (Heteropogon contortus) was the only native grass species found within the Property (Figure 8). Pili (H. contortus) was limited to guiches within the Kiawe-buffelgrass grassland in the northern half of the Property (Table 3). We mapped 1,493 pili (H. contortus) plants in 66 locations within the Property. All plants were limited to guiches within the Kiawe-buffelgrass grassland in the northern half of the Property. Most individuals occurred in the southern drainage guillies of the grassland, becoming less abundant to the north. Adult plants were flowering at the time of our surveys. We did not observe signs of superficial damage or disease.

Five endemic Hawaiian moon flower (*Ipomoea tuboides*) vines were observed within the Property; all of which are limited to the southern 'a'ā portion of the Property (Table 3, Figure 8). At the time of the survey all plants were flowering.

One hundred and one nehe (Lipochaeta rockii) were found distributed in 24 clusters across the Property (Figure 8). All were within the southern 'a'ā portion of the Property. Two large clusters

SWCA Environmental Consultants

Botanical Survey of Honua'ula / Wallea 670, Kihei, Maul

contained 22 and 23 individuals respectively and were located in the center of the mixed *kiawe-wiliwili* shrubland. Smaller clusters (< 10 individuals) were found from central to southwestern portion of the shrubland. Clusters ranged from < 1 m^2 to 78.5 m^2 in area.

Twenty-one naio (Myoporum sandwicense) shrubs/trees were observed in 17 locations distributed throughout the Kawe-willim! shrubland (Table 3, Figure 8). No naio (N, sandwicense) seedlings were found. Fifteen of the 17 locations were occupied by a single shrub/tree. Aerial cover ranged from < 1 m² to 78.5 m², the largest of which consisted of three shrubs/trees.

Forty-three *kolomona* (Senna gaudichaudii) trees were mapped at 32 locations within the Property (Figure 8). The majority (37 individuals) of the plants occurred in the southern portion of the mixed *klawe-wiliwili* shrubland. The cluster size ranged from one to five individuals, and 24 of 59 mapped locations consisted of solitary plants. The areal extent ranged from < 1 \rm{m}^2 to 19.6 \rm{m}^2 . Evidence of herbivory was observed at four of 29 locations. Many of the plants found were flowering and/ or fruiting at the time of our surveys.

We mapped 113 \$\frac{\pi}{\text{soft}}\) wines at 49 locations within the Property (Table 3, Figure 8). These wines occurred primarily in the central and northern edge of the 'a'a lava flow. Larger clusters (> 5 individuals) tended to be located in the central portion of the klawe-willwill shrubland. Seedlings were observed at only one location and no signs of damage or herbivory were detected.

A second species of *ānunu (Sicyos pachycarpus) was found within the Property (Figure 8). Six hundred and three *S. pachycarpus* were mapped in 102 locations. The size of clusters varied greatly and ranged from one to 110 plants per location. The majority of the larger clusters (> 15 individuals) were concentrated in the center of the *kiawe-wiliwili* shrubland. Approximately 52% of mapped plants were seedlings. Many adults were observed flowering and/ or fruiting. Most of the vines appeared to be healthy; only one plant showed signs of herbivory.

3.4 GIS Density Analysis

Table 2 illustrates how SWCA botanists weighted each species in Group 1 (from Table 1) for density analysis. The resulting density analysis, conducted at a resolution of 100 m (328 ft) illustrated the core areas occupied by the highest densities of the most significant plant species. Figure 9 illustrates the results of the weighted density analysis for the eight most important native plant species. The colors represent the weighted average of the densities of the eight species.

3.5 Aerial Reconnaissance Survey

Wiliwili (E. sandwicensis) and klawe (P. pallida) trees were the most distinctive tree species observed from aerial surveys. In contrast, understory was difficult if not impossible to identify from the air. Dense stands of wiliwili trees (E. sandwicensis) were found in several areas adjacent to, and well outside of, the Property (Figure 10). This includes a large geographical area of approximately 400 ha (1,000 ac) east of Pu'u Oial (Figure 11), stretching from the southern boundary of the Property into the Makena property and Ahihi-Kinau Natural Area Reserve in the south, and from the Makena Resorts southeast of Honua'lia toward the 'Uiupalakua Ranch. Our aerial reconnaissance confirmed input from others (A.C. Medeiros, USGS, pers. comm.; Altenberg 2007) suggesting that several additional high density willwilif (E. sandwicensis) groves may be found near Pu'u Olai, Kanaio, Pu'u O Kali, Makena (Figure 12), La Perouse, Kaupo, and Lualallua.

4.0 DISCUSSION

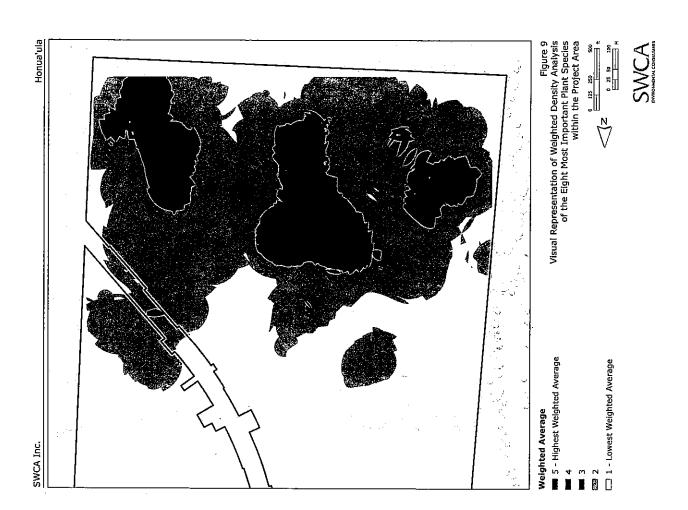
The Property was viewed by Char and Linney (1988) and Char (1993, 2004) as having unremarkable vegetation. Until SWCA (2006) and Altenberg (2007), there had been no recognition of the remnant mixed *klawe-willwili* shrubland as an area worthy of special recognition. Similarly, there have been no previous efforts by any Federal, State, local government agency, or conservation Non-governmental organizations (NGOs) to acquire and protect any portion of the Property.

SWCA Inc. Honua'ula



Figure 10 - An east-northeasterly aerial view of the remnant mixed kiawe-wiliwili shrubland within and adjacent to the southern and southeastern boundaries of Honua'ula, on Makena Resort and Ulupalakua Ranch lands, respectively.





SWCA Inc. Honua'ula



Figure 12. An easterly aerial view of dense remnant mixed kiawe-willwill shrublands surrounding the Makena Sewage Treatment Facility.






Figure 11 - A westerly aerial view of the dense remnant mixed kiawe-wiliwili shrublands adjacent to Pu'u Olai.



The remnant native vegetation in the remnant mixed kiawe-wiliwili shrubland represents a highly degraded lowland dry shrubland in which wiliwili trees (E. sandwicensis) are a natural component. High density wiliwili (E. sandwicensis) stands occur in other locations throughout the region. Altenberg (2007) identified eight areas in southeast Maui, including the Property, where wiliwili (E. sandwicensis) groves are found. In this study, we also found dense wiliwili (E. sandwicensis) groves east of Pu'u Olai.

Far from being pristline, this dry shrubland has been degraded by human activities including unrestricted grazing by ungulates, cattle grazing, invasive plant species, road works, *klawe* (*P. pallida*) logging, and military activities. Only 26 of the 146 species reported from the parcel are native, 14 of these are endemic, and 120 are introduced non-native species (Figure 6).

Canavalia pubescens Hook. & Arnott is "...uncommon in open dry sites such as lava fields, kiawe thickets, and dry forest, 15-540m, on Ni'hau, Kaua'i (Nāpali Coast), Lāna'i, and leeward East Maui" (Wagner et al. 1999). In 1997, the species was added as a candidate species by the U.S. Fish and Wildlife Service (USFWS). The most recent USFWS (2009) information on the species includes the following:

"Canavalla pubescens is found on dry, open lava fields and in dryland forest. On Kauai, C. pubescenss was found in open, molet forest and in dry scrub forest at elevations between 180 to 2,900 feet (ft) (55 to 844 meters (m)). On Milhau, this species was last seen growing on an exposed basalt ledge at 300 ft (91 m) in elevation. On Lanai, C, pubescens was observed growing among sun-scorched lava rocks along a coastal trail at 50 ft (15 m) everation with Cordia subcordata (kuu) (H. Oppenheimer, PEP Program, pers. comm. 2007). On Maul, C, pubescens is found on recent lava flows in Erythrina (williwill) lowland dryland forest and shrubland with the following native species: Capparis sandwichiana (maipallo), Chamaseyce celastroides var. Iorifolia (akoko), Dodonaes viscoas (aalli), Ipomoea spp. (no common name), Morinda spp. (noni), Sida fallax (Illma), Rauvollia sandwicensis (hao), and Waitheria indica (uhaloa); at elevations between 80 to 400 ft (24 th 12.2).

"Currently, Canavalla pubescens is found on the island of Maui (HBMP 2008; H. Oppenheimer, Plant Extinction Pervention Program, pers. comm. 2006; F. Sarr, U.S. Oppenheimer, Plant Extinction Pervention Program, pers. comm. 2006, Moplants Verse observed at the last known location of this species on Lanal in 2007; however, it could pussibly be found there again (H. Oppenheimer, pers. comm. 2007). There were a few individuals at Palauca-Keahou, but this area is currently undergoing development (Altenburg 2007, pp. 12-13; H. Oppenheimer, pers. comm. 2007)."

"Five populations are known on Maui: Keokea and Puu o Kali with "hundreds" observed; southwest Kalua o Lapa with two individuals; Papaka Kai with six individuals; Ahihi-Kinau with a few individuals; and southeast Pohakea, with at least one individual (HBMP 2008; F. Starr, pers. comm. 2006; H. Oppenhelmer, pers. comms. 2006, 2007). These populations total a little over 200 individuals, with the majority ("hundreds") in one population (Puu o Kali)."

Altenberg (2007), F. Starr (pers. comm.), and H. Oppenheimer (pers. comm.) apparently presumed that the remaining "awikiwiki (C. pubescens) at Palauea-Keahou [Honua'ula] have "... (like) been destroyed by development" (as cited in USFWS 2008a and 2009). Contrary to this pessimistic outlook, all five individual on the Honua'ula Property continue to thrive. No construction or other development related activity other than recent fence building to keep cattle from the kiawe-wiliwili shrubland has been conducted in that area. Honua'ula Partners, L.C. is committed to the Maui County Council as early as March 2006 to insure that all five "awikwiki (C. pubescens) plants within the Property are protected and managed to help ensure their conservation.

The Species Assessment and Listing Priority Assignment Form (USFWS 2009) notes that the USFWS has "promptly reviewed all of the information received regarding the species for the purpose of determining whether emergency listing is needed" and determined that the species "does not appear to be appropriate for emergency listing at this time because the immediacy of

SWCA Environmental Consultants

Botanical Survey of Honua'ula / Wallea 670, Kīhel, Maui

the threats is not so great as to imperil a significant proportion of the taxon within the time frame of the routine listing process."

Nehe (Lipochaeta rockii Sherff) occurs in scattered locations on Maul, but is primarily known from Molokal and Kaho'olawe Where it is scattered to common in coastal sites to dry forests, and along the margins of lava flows (Wagner et al. 1999). As noted above, nehe (L. rockii) within the Property have a distinct led Shape; the leaves are less dissected compared to specimens at other Maui locations. However, it is not recognized as a separate subspecies or variety by botanical authorities (Wagner et al. 1999) and is suggested to easily hybridize with other plants of the Same species (Herbst, Bishop Museum, pers. comm.). It is also not given statutory protection by State or Federal laws.

4.1 Comparison to Adjacent Hawaiian Dry Forests and Conservation Efforts

As stated above, there have been no previous efforts to acquire and protect any portion of the Property. Instead, government conservation efforts for native dry forest ecosystems have been focused on better examples of relatively intact ecosystems such as Pu'u o Kali, 'Auwahi, and similar areas. Figure 13 illustrates existing areas on southeastern Maui where remnant dry forest and shrubland communities are being protected by various entitles.

'Auwahi Forest Reserve (Medelros 2006) is a four hectare (10 ac) remnant native dry forest on the south slope of East Maui at 1,200 m (3,937 ft) elevation (Figure 13). This site has been undergoing restoration since 1997 under a partnership between landowners, government agencies and sclenitists. Since 1997 under a partnership between landowners, government agencies and sclenitists. And solve the species, at least five of which are endangered (Wedeiros 2006).

Pu'u O Kali Forest. Reserve is a remnant wilwili (F. sandwicensis) forest on the slopes of east Maui above Kihel. It is among the most diverse and Intact lowland dry forests on Maui which also supports endangered flora. As Monson (2005) quoted A.C. Medelros, "Pu'u-O-Kali is the only place on this whole side that looks like it did in ancient times... It's the only place where a Hawaiian from long ago would look around and say, 'Oh, I know where I am.' They wouldn't recognize the rest of South Maui."

Kanaio Natural Area Reserve located to the south of the Property encompasses 354 ha (876 ac), portions of which include willwill (E. sandwicensis). Nearly 38% of the vegetation in Kanaio is native with about 14% indigenous and 24% endemic. Twenty-two species of Hawailan dry land forest trees are found in Kanaio, over 35% of the total number of native species in the area (Medeiros et al. 1993).

A relatively pristine remnant native dry forest occurs at Palamanui, a 293 ha (725 ac) mixed use residential and commercial development in Konal, Hawaii'. Sixty two plants species have been described from the native forest there, of which 27 are native and 35 are introduced (Hart 2003). Roughly seven percent of the total Palamanui development parcel consists of a *lama-alahee*-"illahi (*Joispyros-Psydrax-Santalum*) dry forest that has "apparently never received any major disturbance" (Hart 2003, Group 70 International 2004). Three federally listed endangered plant species are found at Palamanui: uhr-uhi (Caesalphina kavaiensis), alea (Nothocestrum brevilforum) and halappepe (Pleomele hawaiiensis). Several large 'akoko (Chamaesyce multiformis), many of which are larger than have ever been seen before, have been described from Palamanui (Group 70 International 2004).

Another plant mitigation and preserve restoration plan has been developed for construction of The Villages at Laibpua in Kealakehe, North Kona on the Island of Hawai'l for the Department of The Villages at Laibpua in Kealakehe, North Kona on the Island of Hawai'l for the Department of The Villages at Laibpua in Kealakehe, LLC and Geometrician Associates, 2008). Originally conceived in 1999, the plan addresses the protection of two listed endangered plants: aupaka (Isodendrion pyrifolium) and uniuti (Caesalpinia kavalensis) and 19 associated endemic and indigenous plants. Fifty-five species of introduced plant species have been recorded within or near the proposed preserves at Laifqua. The several small preserves are planned for Laippua, the largest of which is 26.6 acres in area. The other preserves are 11 and 4 acres in size, with additional mini-typeserves, proposed to protect Individual trees. As with the proposed Native additional mini-type at Honuavita, the Laippua preserves also incorporate archaeological Flant Preservation Area at Honuavita, the Laippua preserves also incorporate archaeological features, and include specific conservation principals, management objectives, and physical plans.

Protection of at least 22 ha (55 ac) of the dry forest remnant at Palamanul is an integral part of the overall development proposal. Significant elements of the proposed preserve management plan for Palamanul (Hart 2003; J. Price, UH Hillo, pers. comm.) are directly relevant to management of the proposed native plant preserve at Honua'ula and have been incorporated into our recommendations.

Project Boundary Reserves

Proposed Management Units for the Blackburn's Shpinx Moth

Image Source: State of Hawaii (LANDSAT) Reserves and Management Units Source: State of Hawaii Boundary Source: PBR Hawaii

4.2 Relevant Dry Forest Research in Hawai'i

In their research studies conducted at Ka'upulehu dry forest on Hawari Island, Cabin et al. (2005) found that excluding ungulates with fencing is effective in helping the recruitment of some native tree species. However, fencing alone was insufficient to restore native dry forests. In another study at Ka'upulehu, Cabin et al. (2002a) experimentally manipulated nicro-site conditions (canopy vs. no canopy), water (amblent vs. supplementall), and weeding (removal vs. non-removal). They also added seeds of isy native species in 64 1m² plots to Investigate the regeneration of native dry forest species. The authors suggest that it is possible to restore degraded dry forests in Hawari by manipulating the ecological conditions particularly for the fast growing understory species which then create indicro-sites more favorable for the establishment of native trees. Cabin et al. (2002b) investigated how light availability (full vs. 50% shade), alien grass control (bulldoze, herbicide, plastic mulch and trim treatments), and out-planting vs. direct seeding affected the establishment of native plants and suppression of invasive grasses. Their results highlight the fact that restoration can be site specific and hence it is important to examine species and treatment specific responses to these species before attempting large scale conservation efforts. They also suggest that relatively simple techniques can be used to simultaneously suppressi invasive grasses and establish populations of vigorous native understory simplecke even at large scales.

These and other related studies (Allen 2000, Blackmore and Vitousek 2000, Cabin et al. 2000a, 2000b, 2001; Chang 2000, Chinera 2004, Cordell et al. 2001, 2002; D'Antonio et al. 1998, Henderson et al. 2004, Litton et al. 2004, Merlin and Juvik 1992, Sandquist et al. 2004, Stratton 1998, and Tunison 1992) give hope that even small restoration efforts consisting of a few hectares can help provide habitat for rare native dry forest species and can subsequently serve as urgently-needed sources of propagation. This hope is reinforced by the numerous sources on urgently-needed sources of propagation of rare native Hawaiian plants specifically for landscaping (e.g., Taminii 1999, Friday 2000, Wong 2003, Sornhorst and Rauch 2003, CTAHR 2006).

5.0 PROPOSED MITIGATION MEASURES

The Maui County Council promulgated 28 specific conditions in granting a Phase I project district zoning approval. Specific conditions related to vegetation within the Property appear in the following paragraphs.

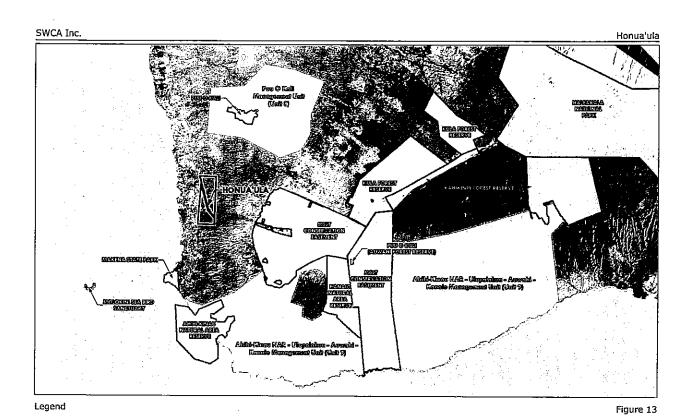
"7. That Honua'ula Partners, LLC, its successors and permitted assigns, shall prepare an animal management plan that shall be submitted during Project District Phase II processing and approved by the Department of Land and Natural Resources prior to submittal of Project District Phase III processing. Said plan shall include procedures for the management of animal intrusions including, but not limited to, construction of boundary or perimeter fencing, wildlife control permits, and rodent and feral cat control. Honua'ula Partners, LLC, its successors and permitted assigns, shall implement the approved animal amanagement plan. The Department of Land and Natural Resources may require periodic updates of the plan.

27. That Honua'ula Partners, LLC, its successors and permitted assigns, shall provide the report "Remnant Wiliwili Forest Habitat at Wailea 670, Maui, Hawaii by Lee Altenberg, Ph.D.", along with a preservation/mitigation plan, to the State Department of Land and Natural Resources, the United States Fish and Wildlife Service, and the United States Corps of Engineers for review and recommendations prior to Project District Phase 11 approval. The Maul Planning Commission shall consider adoption of the plan prior to Project District Phase II approval.

Such plan shall include a minimum preservation standard as follows: That Honua'ula Partners, LLC, its successors and permitted assigns, shall establish in perpetuity a

Vicinity Conservation Efforts

SWC



Conservation Easement (the "Easement"), entitled "Native Plant Preservation Area", for the conservation of native Hawaiian plants and significant cultural sites in Khiel-Makena Project District 9 as shown on the attached map. The Easement shall comprise the portion of the property south of lattude 20°401'9, CoU'N, excluding any portions that the State Department of Land and Natural Resources, the United States Fish and Wildlife Service, and the United States Corps of Engineers find do not menit preservation, but shall not be less than 18 acres and shall not exceed 130 acres.

The scope of the Easement shall be set forth in an agreement between Honua'ula Partners, LLC and the County that shall include:

- a. A commitment from Honua'ula Partners, LLC, its successors and permitted assigns, to protect and preserve the Essement for it the protection of naive Hawaiian plants and significant cultural sites worthy of preservation, restoration, and interpretation for public education and enrichment consistent with a Conservation Plan for the Easement developed by Hounda'ula Partners, LLC and approved by the State Department of Land and Natural Resources, the United States Geological Survey, and the United States Fish and Wildlife Service, and with a Cultural Resource Preservation Plan, which includes the management and maintenance of the Easement, developed by Honua'ula Partners, LLC and approved by the State Department of Land and Natural Resources (collectively, the "Conservation Plans").
- That Honua'ula Partners, LLC, its successors and permitted assigns, shall agree to confine use of the Easement to activities consistent with the purpose and intent of the Easement.
- c. That Honua'ula Partners, LLC, its successors and permitted assigns, shall be prohibited from development in the Easement other than erecting fences, enhancing trails, and constructing structures for the maintenance needed for the area, in accordance with the Conservation/Preservation Plans.
- of. That title to the Easement shall be held by Honua'ula Partners, LLC, its successors and permitted assigns, or conveyed to a land trust that holds other conservation easements. Access to the Easement shall be permitted pursuant to an established schedule specified in the Conservation/Preservation Plans to organizations on Maul dedicated to the preservation of native plants, to their restore and perpetuate native species and to engage in needed research activities. These organizations may enter the Easement at reasonable times for cultural and educational purposes only. e. Honud 'ula Partners, LLC, its successors and permitted assigns, shall be allowed to receive all tax benefits allowable under tax laws applicable to the Easement at the time that said Easement is established in Kihel Makena Project District 9, which will be evidenced by the recordation of the Easement in the Bureau of Conveyances, State of Hawaii ...

Active conservation management of any area to be conserved is integral to the long term success of a mitigation effort. Whether the protected area is 80 ha (200 ac) or 5.3 ha (13 ac), there is no guarantee that the best possible conservation efforts and best management practices will perpetually protect all plant species in the same numbers currently found within the Property. However, the immediate concerns for the preserve on the site should be: 1) elimination of browsing, grazing, and trampling pressure on native plants by feral ungulates, 2) removal of noxious Invasive plant and animal species, 3) protection against wildland frees. Hound that Partners, LLC is proposing to implement the following measures to conserve elements of the remnant kiawe-willwill shrubland and protect native plants and animals on the Property.

A conservation easement, hereinafter referred to as "Native Plant Preservation Area", encompassing a contiguous area within the remnant mixed *kiawe-williwili* shrubland will be dedicated in perpetuity to protect as much of the remnant native lowland dry shrubland plant community as possible. The protected area will meet the 7.3-52.6 he (18-130 ac) directive imposed by the Maui Courty Council, and will ultimately be subject to approval by the Council. The Native Plant Preservation Area will encompass the highest densities of the rarest elements of the native vegetation within the project parcel.

SWCA Environmental Consultants

Botanical Survey of Honua'ula / Wallea 670, Kihei, Maui

- The development will conserve as many of the willwill trees (Erythrina sandwicensis) as
 possible outside the Native Plant Preservation Area and elsewhere within the remnant mixed
 kiawe-willwill shrubland as possible.
- The entire perimeter of the Property has already been fenced to discourage feral ungulates
 from entering the Klawe-willwill shrubland; however, the farce is provids. Fencing
 requirements will be reviewed and undated as establishment of the Native Plant Preservation
 Area and site construction begin. An animal management plan will be implemented as soon
 as possible to ensure that goats, deer, pigs, and stray cattle are removed in a humane
 manner from the Property.
- A Natural Resource Manager will be employed by Honua'ula Partners, LLC to help develop and
 implement specific conservation programs to help ensure the protection of native plants and
 animals within the Native Plant Preservation Area and other areas designated for native plant
 protection throughout the Property.
- Honua'ula Partners, LLC will implement a program to control and eradicate invasive grasses, weeds, and other non-native plants from Native Plant Preservation Area with the exception of the non-native tree tobacco (Nicotana glauca), which is a recognized host plant for the endangered Blackburn's sphinx moth (Manduca blackburn).
- Honua'ula Partners, LLC will implement a native plant propagation program for landscaping
 with plants and seed naturally occurring on the Property. All plants native to the geographic
 area will be considered as potential species for use in landscaping.
- Honua'ula Partners, LLC will implement a seed predator control program to control rats, mice, and other seed predators within the Native Plant Preservation Area.
- Honua'ula Partners, LLC will implement a fire control program to help protect the Native Plant Preservation Area to help insure the success of plant propagation and conservation efforts.
- Honua'ula Partners, LLC will implement an education and outreach program open to the
 public at large, and sponsor service groups to assist with implementation of the management
 programs in the Native Plant Preservation Area and other areas designated for native plant
 protection.
- Honua'ula Partners, LLC will apply for additional program support offered by the State of Hawai'l (Natural Area Partnership Program and Hawai'l Forest Stewardship Program) and U.S. Fish and Wildlife Service to promote sound management of the natural resources on the Property.
- All copies of all SWCA reports prepared for this project, including the Conservation and Stewardship Plan, along with Altenberg (2007) will be submitted to the Department of Land and Natural Resources (DLNR), USFWS, U.S. Geological Survey, and U.S. Army Corps of Engineers for review and comment.
- Long-term vegetation monitoring during wet and dry seasons will be continued to evaluate
 the health of native plants, and to support the development of the conservation and
 stewardship plan for the Native Plant Preservation Area and other areas designated for native
 plant protection.
- Finally, a multi-species Habitat Conservation Plan (HCP), to include the candidate endangered 'awikiwiki (Canavalia pubescens) is being prepared under Section 10(a)(1)(B) of the Endangered Species Act and in collaboration with DLNR and USFWS.

Taken together with the mitigation measures identified for wildlife (SWCA 2009), these actions fully satisfy the objectives and the intent of the special Project District Phase I conditions promulgated by the Maui County Council and recommendations of State and Federal resources agencies.

SWCA Environmental Consultants

23

6.0 LITERATURE CITED

Allen, W. 2000. Restoring Hawaii's dry forests. Bioscience 50: 1037-1041

Altenberg, L. 2007. Remnant Willwili forest habitat at Wallea 670, Maui, Hawaii. University of Hawai'i, Manoa. Available at http://dynamics.org/Altenberg/PROJECTS/MAUI/WAILEA_670/. Barbour, M.G., J.H. Burk, and W.D. Pitts. 1987. Terrestrial plant ecology. Chapter 9: Method of sampling the plant community. Menlo Park, CA: Benjamin/Cummings Publishing Co.

Blackmore, M. and P.M. Vitousek. 2000. Cattle grazing, forest loss, and fuel loading in a dry forest ecosystem at Pu'u Wa'awa'a Ranch, Hawaii. Biotropica 32: 625-632.

Bornhorst, H.L., and F.D. Rauch. 2003. Native Hawaiian plants for landscaping, conservation, and reforestation. Ooperative Extension Service, College of Tropical Agriculture and Human Resources, University of Hawaii at Manoa, Honolulu.

Bruegmann, M.M. 1996. Hawaii's dry forests. Endangered Species Bulletin 11: 26-27.

Cabin, R.J., S. Weller, D. Lorence, T. Flynn, A. Sakai, D. Sandquist, and L. Hadway. 2000a. Effect of long-term ungulate exclusion and recent alien species control on the preservation and restoration of a Hawaiian tropical dry forest. Conservation Biology 14: 439-453.

Cabin, R.J., S. Cordell, D.R. Sandquist, J. Thaxton, and C. Litton. 2000b. Restoration of tropical dry forests in Hawaii: Can sclentific research, habitat restoration, and educational outreach happly coexist within a small private preserve? 16th Int'l Conference, Society for Ecological Restoration, August 24-26, Victoria, Canada.

Cabin, R.J., S. Cordell, S.G. Weller, and L.J. Hadway. 2001. Dry forest restoration in Hawaii. Annual Meeting of the Society for Conservation Biology, Hilo, Hawaii (abstract).

Cabin, R.J. S.G. Weller, D.H. Lorence, S. Cordell, and L.J. Hadway. 2002a. Effects of microsite, water weeding, and direct seeding on the regeneration of native and allen species within a Hawaiian dry forest preserve. Biological Conservation 104: 181-190.

Cabin, R.J, S.G. Weller, D.H. Lorence, S. Cordell, and L.J. Hadway, R. Montgomery, D. Goo, and A. Urakami. 2002b. Effects of light, allen grass, and native species additions on Hawaiian dry forest restoration. Ecological Applications 12: 1595-1610.

forest restoration. Ecological Applications 12: 1595-1610.

Chang, M.M. 2000. Vegetation structure and seedling ecophysiology of *Diospyros sandwicensis* and *Lantana camara* in a Hawaiian dry forest. MS thesis in Botany, University of Hawaii at Manna, Plonolulu.

Char, W.P. 1993. Wailea Ranch (Maul Wallea 670) Botanical Survey Update, letter report dated 19 July 1993 to D. Hulse, PBR Hawaii.

Char, W.P. 2004. Wailea 670 Property Botanical Resources Update, letter report dated 30 August 2004 to Charles Jencks, Wailea 670 Associates.

Char, W.P. and G.K. Linney. 1988. Botanical Survey Maui Wallea 670 Project Wallea, Makawao District, Island of Maui. Contract report prepared for PBR Hawaii.

Chimera, C. 2004. Vegetation structure determines seed rain in a Hawaiian dry forest. Abstract, in: Landscape Change and Ecosystem Disturbance, Islands and Continents. 47th Annual Symposium of the International Association of Vegetation Science, Honolulu.

CTAHR. 2006. College of Tropical Agriculture and Human Resources, University of Hawaii, Hawaiian Native Plant Propagation Database. Avaliable at: http://pdcs.stahr.hawaii.edu;591/hawnorop/default.html

SWCA Environmental Consultants

82

Botanical Survey of Honua'ula / Wallea 670, Kihel, Maul

Cordell, S., R.J. Cabin, and L.J. Hadway. 2001. Resource partitioning among native Hawaiian dry forest trees. Annual Meeting of the Society for Conservation Biology, Hilo, HI (abstract).

Cordell, S., R.J. Cabin, S.G. Weller, and D. Lorence. 2002. Simple and cost-effective methods to control fountain grass in dry forests (Hawaii). Ecological Restoration 20: 139-140.

D'Antonio, C.M., R.F. Hughes, M. Mack, D. Hitchcock, and P.M. Vitousek. 1998. The response of native species to removal of invasive exotic grasses in a seasonally dry Hawaiian woodland. Journal of Vegetation Science 9: 699-712

Erdman, P., Ulupalakua Ranch, personal communication.

Evenhuis, N.L. and L.G. Eldredge, editors. 1999-2002. Records of the Hawaii Biological Survey. Bishop Museum Occasional Papers Nos. 58-70.

Friday, J.B. 2000. Seed technology for forestry in Hawali. Cooperative Extension Service, College of Tropical Agriculture and Human Resources, University of Hawaii at Manoa, Honolulu, 15 pp.

Gagne, W.C. and L.W. Cuddihy, 1999. Vegetation. Pp. 45-114 in: The Manual of the Flowering Plants of Hawai', Revised Edition, Vol. 1., W.L. Wagner, D.R. Herbst, and S.H. Sohmer. University of Hawaii Press and Bishop Museum Press, Honolulu.

Group 70 International, Inc. 2004. Final Environmental Impact Statement, Palamanui, A Project by Hiluhilu Development, North Kona, Hawai'i.

Hart, P. 2003. Biological Reconnaissance Lands of Ka'u, North Kona, Hawai'i. Contract report prepared for Group 70 International, Honolulu, HI.

Hawaii Biodiversity and Mapping Program. 2006. Canavalla pubescens. http://hbmp.hawaii.edu/printpage.asp?spp=PDFAB0Q0N0, downloaded on March 14, 2007. Henderson, S., S. Evans, D. Faucette, L. Koerte, L. Schnell, D. Scott, L. Tamimi, and S. Veriato. 2001. Ecosystems management of the Pohakuloa Piain, Island of Hawaii. Annual Meeting of the Society for Conservation Biology, Hilo, HI (abstract).

Herbst, D. Bishop Museum, personal communication.

Leonard Bisel Associates, LLC and Geometrician Associates. 2008. La'iopua Plant Mitigation and Preserve Restoration Plan. Contract report prepared for the State of Hawaii, Department of Hawaiian Home Lands.

Litton, C.M., D.R. Sandquist, and S. Cordell. 2004. An invasive grass species affects carbon cycling in Hawaiian dry forest. Abstract, in: Landscape Change and Ecosystem Disturbance, Islands and Continents. 47th Annual Symposium of the International Association of Vegetation Science, Honolulu, HI.

Medelros, A.C. US Geological Survey, personal communication.

Medeiros, A.C. 2006. Restoration of native Hawaiian dryland forest at Auwahi, Maui. USGS FS 2006-3035.

Medeiros, A.C., L.L. Loope, and C. Chimera. 1993. Biological inventory and management recommendations for Kanaio Natural Area Reserve. Report to Hawail Natural Area Reserve Commission. Haleakala National Park.

Meriin, M.D. and J.O. Juvik. 1992. Relationships among native and alien plants on Pacific Islands with and without significant human disturbance and feral unplates. Pages 957-624 in C.P. Stone, C.W. Smith, and J.T. Tunison (eds.) Alien plant invasions in native ecosystems of Hawaii. Cooperative National Park Resources Studies Unit, University of Hawaii, Honolulu, Hawaii

Botanical Survey of Honua'ula / Wallea 670, Kihel, Mau

Monson, V. 2005. Precious petals. Article and interview of Dr. Art Medeiros on Pu'u O Kali dry forest reserve. Botanic Gardens Conservation International.

Noss, R.F. and R.L. Peters. 1995. Endangered ecosystems: a status report on America's vanishing habitat and wildlife. Defenders of Wildlife, Washington, D.C.

Oppenheimer, H., Plant Extinction Prevention Program, personal communication

PBR Hawaii. 1988. Final Environmental Impact Statement, Wallea, Maui, Hawaii. Prepared for GCR/ VMS Maui 670/ VMS Managing Partner Waliuku, Maui, HI.

Price, J.P., University of Hawaii at Hilo, personal communication.

Price, J.P., S.M. Gon, J.D. Jacobi, and D. Matsuwaki. 2007. Mapping Plant Species Ranges in the Hawaiian Islands: Developing a Methodology and Associated GIS Layers. Hawai'l Cooperative Studies Unit, University of Hawai'i at Hilo, Tech. Rept. HSCU-008.

Rock, J.F. 1913. The indigenous trees of the Hawaiian Islands. Reprinted in 1974 by Pacific Tropical Botanical Garden and Charles F. Tuttle, Lawai, Kauai, HI and Rutland, Vt.

Sandquist, D.R., S. Cordell, and C. Litton. 2004. Water and carbon-use responses to removal of non-native foundrial grass in a Hawalian Iowland dry forest. Abstract, in: Landscape change and ecceystem disturbance, islands and continents. 47th Annual Symposium of the International Association of Vegetation Science, Honolulu, HI.

Silverman, B.W. 1986. Density estimation for statistics and data analysis. Chapman and Hall, NY.

Starr, F. US Geological Survey, personal communication.

Stratton, L. 1998. Ecophysiological adaptations to water resource limitations in Kanepu'u dry forest, Lanal, Hawaii. Ph.D. dissertation, Department of Botany, University of Hawaii at Manoa, Honolulu, HI.

Stratton, L. 1998. Ecophysiological adaptations to water resource limitations in Kanepu'u dry forest, Lanai, Hawaii. Ph.D. dissertation, Department of Botany, University of Hawaii at Manoa, Honoluju. H..

SWCA. 2006. Draft conservation and stewardship plan, Honua'ula / Wailea 670, Kihej, Maui. Contract report prepared for WCPT/GW Land Associates, LLC, May 2006.

SWCA. 2009. Wildlife survey of Honua'ula (Wallea 670), Kihei, Maui. Contract report prepared for Honua'ula Partners, LLC. March 2009.

SWCA. MS in prep. Revised conservation and stewardship plan for Honua'ula (Wallea 670), Kihei, Maui. Contract report prepared for Honua'ula Partners, LLC.

Tamimi, L.N. 1999. The use of native Hawaiian plants by landscape architects in Hawaii. M.S. Thesis in Landscape Architecture, Virginia Polytechnic Institute and State University, Blacksburg,

Tunison, T. 1992. Fountain grass control in Hawaiian Volcanoes National Park: management considerations and strategies. Pages 376-393 in C.P. Stone, C.W. Smith, and J.T. Tunison (eds), Allen plant invasions in native ecosystems of Hawaii. CPSU, University of Hawaii, Honolulu, HI.

U.S. Fish and Wildlife Service. 2008a. Species Assessment and Listing Priority Assignment Form for Canavalia pubescens. Region 1. March 2008.

U.S. Fish and Wildlife Service. 2008b. Endangered and Threatened Wildlife and Plants; Review of Native Species That Are Candidates for Listing as Endangered or Threatened; Annual Notice of Findings on Resubmitted Petitions; Annual Description of Progress on Listing Actions; Proposed Rule. Federal Register 73(238):75175-75244.

SWCA Environmental Consultants

8

Botanical Survey of Honua'ula / Wallea 670, Kihei, Maui

U.S. Fish and Wildlife Service. 2009. Species Assessment and Listing Priority Assignment Form for Canavalla pubescens. Region 1. March 2009.

U.S. Geological Survey. 2006. A gap analysis of Hawai'i. A geographical approach to planning for biological diversity.

Wagner, W.L., D.R. Herbst, and S.H. Sohmer. 1999. Manual of the flowering plants of Hawaii. University of Hawaii Press and Bishop Museum Press, Honolulu, Bishop Mus. Special Publications. Wagner, W.L., and D.R. Herbst. 1999. *Canavalia. In* Wagner, W.L., D.R. Herbst, and S.H. Sohmer (eds.), Manual of the Flowering Plants of Hawaii. University of Hawaii Press and Bishop Mus. Press, Honolulu, Bishop Museum Special Publications. Pp. 649-655. ___

Williams, J. 1990. The Coastal Woodland of Hawaii Volcanoes National Park: Vegetation Recovery in a Stressed Ecosystem. Cooperative National Park Resources Studies Unit, Tech. Rep. 72, 83 pp.

Wong, S.K. 2003. Going native: nurseries that grow native Hawaiian plants for landscaping are helpling to rescue some of the world's most endangered flora. Office of Hawaiian Affairs, available at: http://www.oha.org/pdf/kwo04/0403/10.pdf.

APPENDIX A

CHECKLIST OF PLANTS REPORTED FROM HONUA'ULA

Checklist includes plants reported from Honua'ula by Char and Linney (1988), Char (1993, 2004), Altenberg (2007), and SWCA (this study). Plant names appear alphabetically by family and then by species into each of three groups: Ferns and Fern Allies (Pteridophytes), Monocots, and Dicots. The taxonomy and nomenciature of the flowering plants are based on Wagner et al. (1999), Wagner and Herbst (1999), and Staples and Herbst (2005). Recent name changes are those recorded in the Hawaii Biological Survey series (Evenhuis and Eldredge, eds, 1999-2002). The list includes scientific name with author citation, common English and/or Hawaiian name(s), biogeographic status, and location within the three dominant vegetation types at Honua'ula.

KEY to biographic status:
 E = endemic (occurring only in the Hawaiian Islands);
 I = indigenous (native to the Hawaiian Islands and elsewhere);
 X = introduced or alien (all those plants brought to the Hawaiian Islands after 1778).

KEY to vegetation types: KB = kiawe-buffelgrass grassland;

MG = mixed gulch-vegetation; KW = mixed kiawe-wiliwili shrubland.

KEY to surveys: C = Char and Linney (1988), Char (1993), Char (2004); A ≃ Attenberg (2007); S = SWCA (2008 - this study).

Scientific Name	Common Name	Status	Source	Veg	etation	Туре
			Survey	КВ	MG	KW
PTERIDOPHYTES						
Adiantaceae						
Adiantum capillus-veneris L.	maiden-hair fern	I	С		*	
Doryopteris decipiens (Hook.) J. Sm.	'iwa'iwa	E	C, A, S	*	*	*
Pellaea ternifolia (Cav.) Link	pellaea	I	С		*	*

Scientific Name	Common Name	Status	Source	Veg	etation	Туре
			Survey	KB	MG	кw
Aspleniaceae						
Nephrolepis multiflora (Roxb.) F.M. Jarrett ex. C.V. Morton	sword fern	х	С	*		*
MONOCOTS						
Agavaceae						
Furcraea foetida (L.) Haw.	malina	х	S			*
Cannaceae						
Canna Indica L.	indian shot	x	С	*		
Commelineaceae						
Commelina benghalensis L.	hairy honohono	х	c, s	*	*	*
Commelina diffusa N.L. Burm.	blue day flower	х	С	*	*	
Liliaceae						
Crinum sp.	crinum	×	С	*		
Yucca sp.	уисса	х	.c	*		
Poaceae						
Bothriochloa pertusa (L.) A. Camus	hurricane grass	×	С	*	*	
Brachiara subqudripa (Trin.) A.S. Hitchc	brachiara	х	С	*		
Cenchrus ciliaris L.	buffelgrass	х	c, s			*
Cenchrus echinatus L.	sandbur	×	С	*		

Scientific Name	Common Name	Status	Source	Veg	etation	Туре
			Survey	КВ	MG	KW
Zoysia sp.	zoysia	x	С	*		
DICOTS						
Amaranthaceae						
Amaranthus spinosus L.	spiny amaranth	х	C, S	*	*	*
Asclepiadaceae						
Asclepias physocarpa (E.Mey.) Schitr.	balloon plant	х	c, s	*		*
Stapelia gigantea (N.E. Brown)	zulu giant	х	S			*
Asteraceae						
Ageratum conyzoides L.	maile hohono	х	c, s	*	*	*
Bidens cynapiifolia Kunth	beggar tick	x	C, S	*	*	*
Bidens pilosa L.	Spanish needle	x	c, s	*	*	*
Calyptocarpus vialis Less.	straggler daisy	х	c, s			*
Centaura melitensis L.	star thistle	×	Ś			*
Cirsium vulgare (Savi) Ten.	bull thistle	х	s	<u> </u>	-	*
Conyza bonariensis (L.) Cronq.	hairy horseweed	×	С	*		
Conyza canadensis (L.) Cronq.	horseweed	×	c, s	*		*
Crassocephalum crepidioides (Benth.) S.Moore		x	C, S	*	*	*
Emilia fosbergii Nicolson	red pualele	х		*		*

Scientific Name	Common Name	Status	Source	Veg	etation	Туре
			Survey	КВ	MG	ĸw
Chloris barbata (L.) Sw.	swollen finger grass	х	c, s	*	*	*
Chloris radiata (L.) Sw.	plush finger grass	х	С	*	*	*
Cynodon dactylon (L.) Pers	manienie	×	c, s	*		*
Digitaria ciliaris (Retz.) Koeler	Henry's crab grass	×	С	*		
Digitaria insularis (L.) Mez ex Ekman	sour grass	×	C, S	*	*	*
Digitaria radicosa (Presl.) Miq.	digitaria	×	С	*		
Digitaria sp.	crab grass	х	С	*		
Eleusine indica (L.) Gaertn.	goose grass	х	С	*	*	*
Eragrostis cilianensis (All.) Vign. ex Janchen	stink grass	х	С	*	*	
Eragrostis tenella (L.) Beauv. ex R. & S.	love grass	х	С	*		
<i>Eragrostis</i> sp.	eragrostis	x	С	*		
Heteropogon contortus (L.) P. Beauv. ex Roem. & Schuit.	pili grass	Ę	C, A, S	*	*	*
Panicum maximum L.	guinea grass	×	C, S	*	*	*
Panicum torridum Gaud.	kakonakona	E	С			*
Rhynchelytrum repens (Willd.) Hubb.	natal red top	х	C, S			*
Setaria verticillata (L.) P. Beauv.	mau'u pilipili	Х	. с	*	*	*
Tragus berteronianus J.A. Schultes	goat grass	х	С	*	*	*
Urochloa subquadripara (Trin.) R. Webster	signal grass	×	С	*		

Scientific Name	Common Name	Status	Source	Vegetation Type			
			Survey	КВ	MG	KW	
Cactaceae							
Opuntia ficus-indica (L.) Mill.	panini	х	C, S	*	*	*	
Pilocereus royenii (L.) Byles & Rowley	Royen's tree cactus	x	s			*	
Capparaceae							
Capparis sandwichiana DC.	maiapilo	E	C, A, S			*	
Cleome gynandra L.	spider flower	х	С	*		*	
Caryophyllaceae							
Polycarpon tetraphyllum (L.) L.		х	С	*	*		
Chenopodiaceae							
Chenopodium carinatum R.Br.		х	c, s	*	*	*	
Chenopodium murale L.	aheahea	Х	C, S	*	*	*	
Convolvulaceae							
Dichondria repens J. R. & G. Forst.		х	С	*			
Ipomoea indica (J. Burm.) Merr.	koali awahia	I	C, A, S	*	*	*	
Ipomoea obscura (L.) Ker Gawl.	yellow bindweed	х	c, s	*			
Ipomoea tuboides (Degener & Ooststr.)	Hawaiian moon flower	E	C, A, S			*	
Merremia aegyptia (L.) Urb.		×	c, s	*	*	*	

Scientific Name	Common Name	Status	Source Survey	Vegetation Type			
				КВ	MG	KW	
Galinsoga parviflora Cav.		х	С	*	*		
Gnaphalium cf. japonicum Thunb.	cudweed	х	С	*	*		
Hypochoeris sp. L.	cat's ear	х	С	*	*	*	
Lactuca serriola L.	prickly lettuce	х	c, s			*	
Lipochaeta rockii Sherff	nehe	E	C, A, S			*	
Parthenium hysterophorus L.	false ragweed	х	S			*	
Sigesbeckia orientalis L.		х	С	*	*		
Sonchus asper (L.) J. Hill	spiny snowthistle	x	С	*	*	*	
Sonchus oleraceus L.	pualele	х	c, s	*	*	*	
Sphagneticola trilobata (L.) Pruski	wedelia	x	s			*	
Synedrella nodiflora (L.) Gaertn.	node weed	x	С	*	*	*	
Tridax procumbens L.	coat buttons	x	c, s	*	*	*	
Verbesina encelioides (Cav.) Benth. & Hook	golden crown beard	×	C, S	*	*	*	
Xanthlum strumarium L. var. canadense (Miller)	cocklebur	х	С	*	*	*	
Zinnia peruviana (L.) L.	wild zinnia	х	c, s	*	*	*	
Brassicaceae							
Cornopus didymus (L.) Sm.	wart cress	×	С	*			

Scientific Name	Common Name	Status	Source	Vegetation Type			
	Constitution reality		Survey	КВ	MG	кw	
Chamaecrista nictitans (L.) Moench	partridge pea	х	c, s	*		*	
Crotalaria incana L.	fuzzy rattiepod	х	С	*			
Crotalaria pallida Aiton	, smooth rattlepod	х	С	*			
Desmanthus virgatus (L.) Willd.	virgate mimosa	х	c, s	*		*	
Desmodium tortuosum (Sw.) DC.	beggar weed	х	С			*	
Erythrina sandwicensis O.Deg.	wiliwili	E	C, A, S	*	*	*	
Indigofera suffritocosa Mill.	iniko	x	C, S	*		*	
Leucaena leucocephala (Lam.) de Wit	koa haole	×	C, S	*	*	*	
Macroptilium lathyroides (L.) Urb.	wild bean	×	c, s	*		*	
Prosopis pallida (Humb. & Bonpl. Ex Willd.) Kunth	kiawe	x	c, s	*	*	*	
Samanea saman (Jacq.) Merr	monkey pod	×	С	*			
Senna alata (L.) Roxb	candle bush	×	С	*			
Senna gaudichaudii (Hook. & Arn.) H.S.Irwin & Barneby	kolomona	1	C, A, S		*	*	
Senna occidentalis (L.) Link	coffee senna	×	c			*	
Lamiaceae		1					
Ocimum basilicum L.	sweet basil	x	C, S	*		*	
Ocimum gratissimum L.	basil	×	C, 5	*	*	*	
Leonotis nepetifolia (L.) R. Br.	lion's ear	×	s		-	*	

Scientific Name	Common Name	Status	Source	Source -		tation Type	
		Jestus	Survey	КВ	MG	ĸw	
Cucurbitaceae							
Cucumis dipsaceus (Ehrenb. ex Spach	wild cucumber	х	C, S	*		*	
Momordica charantia L.	bitter melon	х	c, s	*	*	*	
Sicyos hispidus Hillebr.	'anunu	E	C, A, S			*	
Sicyos pachycarpus Hook. & Arnott	'anunu	E	A, S			*	
Euphorbiaceae							
<i>Chamaesyce celastroides var. lorifolia</i> (A. Gray) Degener & I. Degener	'akoko	Е	A			*	
Chamaesyce hirta (L.) Millsp.	hairy spurge	х	C, 5	*	*	*	
Chamaesyce hypercifolia (L.) Millsp.	graceful spurge	х	¢	*			
Euphorbia heterophylla L.	kaliko	х	c, s	*	*	*	
Phyllanthus tenelius Roxb.		×	c, s	* .			
Ricinus communis L.	castor bean	×	C, S	*	*	*	
Fabaceae							
Acacia farnesiana (L.) Willd.	klu	×	C, 5		*	*	
Bauhinia blakeana Dunn	orchid tree	x	С	*			
Calopogonium mucunoides Desv.		х	С	7		*	
Canavalia pubescens Hook. & Arnott	'āwikiwiki	E	C, A, S			*	
Cassia fistula L.	golden shower	x	c	*			

Ścientific Name	Common Name	ı Name Status	Source	Vegetation Type			
			Survey	КВ	MG	кw	
Nyctaginaceae							
Boerhavia coccinea Mill.		х	С	*			
Boerhavia acutifolia (Choisy) J.W.Moore	alena	I	\$			*	
Boerhavia herbstii Fosb.	alena	E	Α			*	
Boerhavia repens L.	alena	Ī	c, s			*	
Mirabilis jalapa L.	four-o' clock	×	c			*	
Oxalidaceae							
Oxalis corniculata L.	wood sorrel	х	c, s	*	*		
Papavaraceae							
Argemone glauca (Nutt. Ex Prain (Pope)	pua kala	Ε	A, S			*	
Argemone mexicana L.	prickly poppy	х	c, s			*	
Bocconia frutescens L.		x	s			*	
Eschscholzia californica Cham.	California poppy	х	s			*	
Passifloraceae	-						
Passiflora foetida L.	love-in-a-mist	x	С	*		*	
Passiflora subpeltata Ort.	passion flower	х	c, s			*	
Plumbaginaceae							
Plumbago zeylanica 1	'ilie'e	I	C, A, S	*	*	*	

Scientific Name	Common Name	Status	Source Survey	Vegetation Type			
				КВ	MG	KW	
Stachys arvensis L.	stagger weed	х	С	*	*	*	
Malvaceae							
Abutilon grandifolium (Willd.) Sweet	ma'o	х	c, s	*	*	*	
Abutilon Incanum (Link.) Sweet	hoary abutilon	I	C, A, 5	*	*	*	
Malva parviflora L.	cheese weed	х	c, s	*	*	*	
Malvastrum coromandelianum (L.) Garcke	false mallow	х	С	*	*	*	
Sida fallax Walp.	'ilima	1	C, A, S	*	*	*	
Sida rhombifolia L.		х	С	*			
Meliaceae							
Melia azedarach L.	Chinaberry	x	s			*	
Moraceae			-				
Ficus elastica Roxb.ex Hornem	rubber tree	х	С	*			
Ficus microcarpa L. f.	Chinese banyan	×	c, s	*	*		
Myoporaceae							
Myoporum sandwicensis A. Gray	naio	E	C, A, S			*	
Myrtaceae							
Psidium guajava L.	guava	×	С	*			
							

r

Scientific Name	Common Name	Status	Source Survey	Vegetation Type			
				КВ	MG	кw	
Sterculiaceae							
Waltheria indica L.	'uhaloa	İ	C, A, S	*	*	*	
Tiliaceae							
Triumfetta semitriloba Jacq.	Sacramento bur	x	c, s			*	
Verbenaceae							
Lantana camara L.	Sacramento bur	х	C, A, S	*	*	*	

Scientific Name	Common Name	Status	Source	Vegetation Type			
			Survey	КВ	MG	ĸw	
Polygonaceae							
Antigonon leptopus H. & A.	coral vine	х	С	*			
Portulacaceae							
Portulaca oleracea L.	pigweed	×	c, s	*	*	*	
Portulaca pilosa L.	'akulikuli	×	c, s	*	*	*	
Primulaceae				1			
Anagallis viscosa L.	scarlet pimpernel	x	С	*	*	*	
Sapindaceae							
Dodonaea viscosa Jacq.	'a'ali'I	I	C, A, S			*	
Solanaceae							
Capsicum annum L.	chili pepper	х	c, s	*			
Datura stramonium L.	jimson weed	x	С	*	*	*	
Lycopersicon pimpinellifolium (Jusl.)	currant tomato	x -	c, s	*	*	*	
Nicandra physalodes (L.) Gaertn.	apple of Peru	x	С	*	*	*	
Nicotiana glauca R.C. Graham	tree tobacco	×	c, s	*	*	*	
Solanum americanum Mill.	popolo	ı	c, s	*	*	*	
Solanum seaforthianum Andrews		х	5			*	

Botanical Survey of Honua'ula / Wallea 670, Kihei, Maui

Appendix B

Native Plant Information Sheets

Botanical Survey of Honua'ula / Wailea 670, Kihel, Maul

Argemone glauca (Nutt. ex Prain) Pope (Papaveraceae) Hawaiian Name: Pua kala Status: Endemic

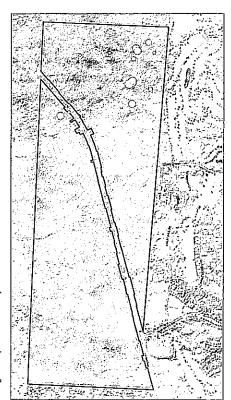
Ecological and Cultural Significance: "Scattered to locally common in coastal dry forest and subablior forest, 0-1,900 m, on the leeward sides of all of the main islands." (Wagner et al 1999). "Early Hawaiians used the seeds and sap of the stalk as a narcotic and analogis for toothacke, neuralgia, and utders; the sap was used to treat warts." (Wagner et al 1999).

Honua'ula Photos: The majority of pua kala clusters occurred in the southwestern portion of the kiawe-wiliwili shrubland, usually in relatively open sunny locations of the lava flow. All plants we observed were flowering at the time of the surveys.





Distribution and Density at Honua'ula: We found 412 *pua kala (Argemone glauca*) in 26 locations within the Property. Most clusters averaged 16 individuals, most of which were seedlings (60%). Canopy cover of *pua kala* clusters ranged from one to 39 m² with the average being 4 m² (n= 26 clusters).



SWCA Environmental Consultants

Botanical Survey of Honua'ula / Wallea 670, Kihel, Maui

Canavalia pubescens Hook. & Arnott (Fabaceae)

Hawaiian Name: 'Ā*wikiwiki*

Status: Endemic (Candidate Endangered Species)

Ecological and Cultural Significance: "Presently uncommon in open dry sites such as lava fields, kiawe thickets, and dry forest, 15-540m, on Ni'hlau, Kaua'l (Näpali Coast), Lāna'i, and leeward East Mauir (Wagner et al 1999). "Five populations are known on Mauir. Keokea and Puu o Kali with "Inindreds" observed, southwest Kalua o Lapa with two individuals, Papaka Kalua or Lapa with seast one individual (HaMP 2008; F. Start, pers. comm. 2006; H. Oppenhelmer, pers. comm. 2006, 2008). These populations total al little over 200 individuals, with the majority ("hundreds") in one population (Puu o Kali)" (USFWS 2009).

Honua'ula Photos: All five 'ā*mikiwiki* were flowering and fruiting at the time of the survey; however, no seedlings were detected. The plants appeared to be healthy with no

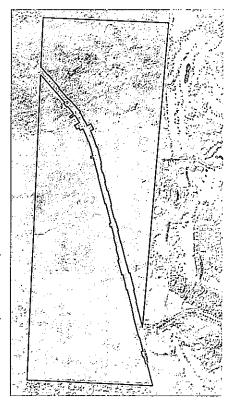
signs of damage or disease.







Distribution and Density at Honua'ula: Altenberg (2007) illustrated GPS points for some 15 plants within the development. During this intensive field survey, however, SWCA's project botanists found only five 'awikiwiki plants.



SWCA Environmental Consultants

Botanical Survey of Honualula / Wallea 670, Kihel, Maul

Capparis sandwichiana DC (Capparaceae)

Hawaiian Name: *Maiapilo*

Status: Endemic

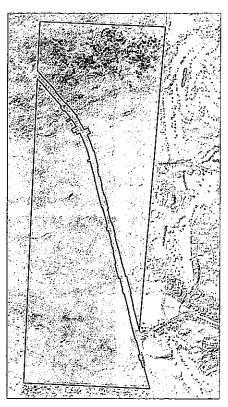
Ecological and Cultural Significance: "Scattered on coral, basaltic rocks, or in soil along the coast or somewhat inland, 0-100 (-575) m, on Midway Atoll, Pearl and Hermes Atoll, Laysan, and all of the main islands" (Wagner et al 1999).

Honua'ula Photos: Several maiapilo clusters were flowering and fruiting but the frequency of seedlings was low (2.5%). About 20% of the plants showed mild to heavy signs of insect herbivory where the epidermis (upper layer of the leaves) appeared to be scrapped away.





Distribution and Density at Honua'ula: *Maiapilo* (*Capparis sandwichlana*) is a common shrub throughout the understory of mixed *khawe-willmil* shrubland. We found 5G3 *malapalio* during the survey and all but one individual was limited to the southern 'a'ā lava flow. Most clusters ranged from one to five individuals, 11 were larger, consisting of six to 10 individuals. The aerial cover of the largest cluster was 531 m², others ranged from one to 314 m² (average cover of 17 m²).



Batanical Survey of Honualula / Wallea 670, Kihel, Maul

Dodonaea viscosa Jacq. (Sapindaceae) Hawailan Name: *A'ali'i*

Status: Indigenous

Ecological and Cultural Significance: "Pantropical; in Hawaii scattered to dominant, often in open sites such as ridges and lava fields, sometimes successional on lava or in pastures, ranging from coastal dunes, low elevation shrubland communities to dry, mesic, and wet forest, also subalpine shrubland, 3-2,350 m, on all of the main islands except Kahoʻolawe' (Wagner et al 1999). "An extremely polymorphic species...Both the breeding system and morphological features of the *Dodonaea viscosa* complex are polymorphic" (Wagner et al 1999). "The fruit and leaves of *Dodonaea* are popular in lei making" (Wagner at al 1999). Photos: One 'a'aii') plant was observed fruiting, and no seedlings were observed in the vicinity of the adult shrubs. All plants were healthy with no detectable signs of damage, disease or herbivory.

Both photos by Forest & Kim Starr (www.hear.org)

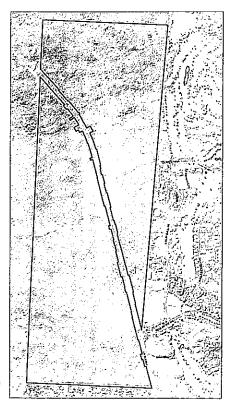
Left: 'a'ali'i flowers from Kanaio, Maui

Right: 'a'all'i near Auwahi, Maui





Distribution and Density at Honua'ula: We observed 16 'a'ali'i in seven locations, all limited to the south western corner of the *kiawe-wiliwili* shrubland. Six of the seven locations had one to four individuals while the largest cluster comprised of six individuals. Average cover of 'a'ali'i is about 26 m's where the aerial cover of two clusters were 79 m's each and the remaining five ranged from one to 20 m?.



SWCA Environmental Consultants

Botanical Survey of Honua'ula / Wallea 670, Kihel, Maul

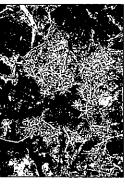
Doryopteris decipiens (Hook.) J. Sm. (Pteridaceae) Hawailan Name: Iwaiwa

Status: Endemic


Ecological and Cultural Significance: Reported from all major Hawaiian Islands and Ni'ihau, Lehua, and Kaho'olawe" (Palmer 2003). "Common in dry shrublands, grasslands and forests, often growing on exposed basalt, 30-915 m" (Palmer 2003).

Honua ula Photos: Some iwalwa plants within the development area showed signs of dehydration, most plants in the largest cluster (16 individuals) were very dry.





Distribution and Density at Honua'ula: Fifty-four *Iwaiwa (Doryopteris decipiens*) ferns were distributed at about 14 locations within the Property. Of these seven ferns were found within the *kiawe-wiliwili* shrubland, the others in the drainage guiches within in the northern portion of the site. The number of individuals within a cluster ranged from one to 16, the majority of which were adults (96%). Aerial cover of the largest cluster was approximately 7 $\rm m^2$ while the others ranged from one to 3 $\rm m^2$.



Botanical Survey of Honua'ula / Wailea 670, Kihei, Maui


Erythrina sandwicensis Degener (Fabaceae)

Hawalian Name: Willwill

Status: Endemic


Ecological and Cultural Significance: "Locally common in dry forest, up to 600m, on leeward slopes of all the main Islands". "The soft, light wood was and still is used for the outriggers of traditional Hawaiian cances. It also was formerly used for fishnet floats and surfboards. The seeds are strung into lei." Wagner et al (1999)

Honua'ula Photos: Most wiliwili trees showed some form of damage, primarily from the Erythnia gall wasp (Quadristichus erythrinae kim) and the seed eating bruchld beetle (Specularius impressibrora Pilo). Many trees were flush with new leaves following heavy rains in the spring of 2008, suggesting recovery from gall wasp damage.





Distribution and Density at Honua'ula: Wiliwili (Erythrina sandwicensis) is the most common native tree species in the *kiawe-willwill* shrubland. We mapped a total of 2478 individuals of which 2439 octured in the southern 435 portion of the Property in groves of various sizes. The largest groves (>15 individuals) tended to be located in the eastern portion of the kiawe-willwill shrubland. The frequency of adult willwill trees was greater (86%) than seedlings and juveniles.



SWCA Environmental Consultants

Botanical Survey of Honua'sla / Wallea 670, Kihei, Maul

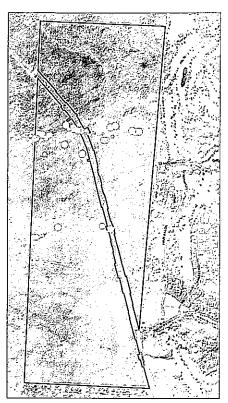
Heteropogon contortus (L.) P. Beauv. ex Roem. & Schult. (Poaceae)

Hawailan Name: Pili grass Status: Indigenous Ecological and Cultural Significance: "Widely distributed throughout the tropics; in Hawal'i 占 Indigenous or possibly a Polynesian introduction, occurring on dry rocky cliffs, ledges, or slopes close to ocean exposure, 0-700 m, on all the main islands" (Wagner et al 1999). In dryer places, pili was favored for thatching material because of its pleasant odor, and was often used under a finishing thatch of ti, hala, or kö (Abbott 1992). **Honua'ula Photos:** Pili grass (Heteropogon contortus) was the only native grass species found within the project area. Adult plants were flowering at the time of our surveys. We did not observe signs of superficial damage or disease.





Distribution and Density at Honua'ula: Pill grass was limited to guiches within the klawebuffel grass grassland in the northern half of the Project site. Most of pill grass occurred in the southern drainage guilles of the grassland, becoming less abundant to the north. We mapped 1493 pili grass plants in 66 locations within the Property.



Botanical Survey of Honua'ula / Wailea 670, Kihel, Maul

Ipomoea tuboides Degener & Ooststr. (Convolvulaceae) Hawaiian Name: Hawalian Moon Flower

Status: Endemic

Ecological and Cultural Significance: "Occurring on arid rocky talus slopes or aa lava, 0-610 m, on all of the main Islands" (Wagner et al 1999).


Honua'ula Photos: At the time of the SWCA 2008 surveys, all the Hawaiian moon flower plants within the development were flowering.





Photo above by Forest & Kim Starr of Ipomoea tuboldes at Kanalo, Maui. (www.hear.org).

Distribution and Density at Honua'ula: Five Hawaiian moon flower (*Ipomoea tuboides*) vines were observed within the southern 'a'ā portion of the Property .



SWCA Environmental Consultants

Botanical Survey of Honua'ula / Wallea 670, Kihel, Maul

Lipochaeta rockii Sherff (Asteraceae) Hawaiian Name: Nehe

Status: Endemic

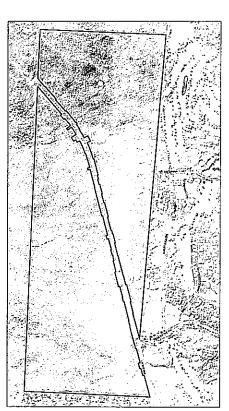
Ecological and Cultural Significance: "Scattered to common in coastal sites to dry forest, often in disturted areas and margins of lava flows, 15-550m, on Moloka'i, from scattered localities on Maul, common the coast on Kaho'olawe, also a single collection presumably from Hawai'i" (Wagner et al 1999). Synonymous with *L. Iobata* (Gaud.) DC var. *makenensis* Degener & Sherff, *L. rockli* today is not recognized as a separate variety or subspecies (Herbst, Bishop Museum, pers. comm.)

Honua'ula Photos: The population of nehe within the Honua'ula project area has a unique leaf shape.





Distribution and Density at Honua'ula: One hundred and one *nehe* (*Lipochaeta rockil*) were found distributed in 24 locations. Two large clusters contained 22 and 23 individuals respectively and were located in the center of the mixed *klawe-willwili* shruband. Smaller clusters (< 10 individuals) were found from center to southwestern portion of the shrubland. The aerial cover of clusters ranged from < 1 m² to 78.5 m².



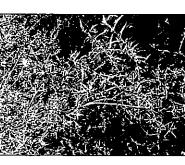
Botanical Survey of Honua'ula / Wailea 670, Kihel, Maui


Myoporum sandwicense A. Gray (Myoporaceae) Hawailan Name: *Naio* Status: Indigenous


Ecological and Cultural Significance: "Occurring on Mangaia in the Cook Islands and Hawali', in Hawali', occasional to common in strand vegetation, dry forest, 'a'ā lava, mesic to wet forest, and a dominant element of subalpine forest, 0.2,380 m, probably on all of the main islands but not documented from Kahoʻolawe' (Wagner et al 1999). "The wood, while drying or burning, has an odor similar to that of sandalwood. It was once shipped to China as a substitute after the local sandalwood supply was exhausted, but it was not accepted. Also,it formerly was a preferred wood for house frames" (Wagner et al 1999).

Honua'ula Photos:









SWCA Environmental Consultants

Botanical Survey of Honualula / Wallea 670, Kihel, Maul

Senna gaudichaudii (Hook. & Arnott) H. Irwin & Barneby (Fabaceae) Hawaiian Name: Kolomona, uhiuhi

Status: Indigenous

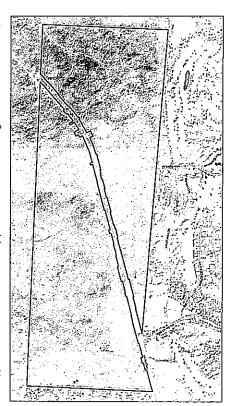
Ecological and Cultural Significance: "Occurring in the Pacific Basin, including the New Hebrides, Austral Islands, Rapa, Henderson Island, Filj, Hawal'i, and perhaps New Caledonia and Tahiti; in Hawal'i primarily occurring in leward sites usually on talus stopes, lava flows, or rocky sites in coastal Leucaena-Prosopis shrubland, disturbed hala forest, dry forest, and occasionally lower portions of mesic forest, 5-920 m, doctimented from all of the main islands except Ni'ihau and Kaho'olawe" (Wagner et al 1999).

Honua'ula Photos: Evidence of herbivory was observed at four of 32 locations. Many of the plants found were flowering and / or fruiting at the time of our surveys.





Distribution and Density at Honua'ula: Thirty-nine kolomona (Senna gaudichaudii) trees were mapped at 23 Locations within the Property. Most were distributed in the southern portion of the missed klawe-wilkwili shrubland. The cluster size ranged from one to five inclividuals, and 24 of 32 mapped locations consisted of solitary plants. The aerial cover ranged from < 1 m² to 19.6 m².



Botanical Survey of Honua'ula / Wailea 670, Kinei, Maui


Sicyos hispidus Hillebr. (Cucurbitaceae) Hawailan Name: Yanun Status: Endemic

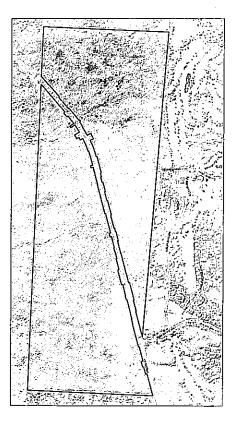
Ecological and Cultural Significance: "Occurring in dry forest or allen vegetation, from near sea level up to 800 m, on Moloka'), Läna'), Maui in the valley area from Kahului and Kihej, and Hawai'i in the North Kona area" (Wagner et al 1999).

Honua'ula Photos: 'Ănunu vines within the Property did not show any signs of damage or herbivory.









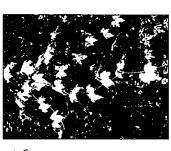
Botanical Survey of Honua'ula / Wallea 670, Kithei,

Sicyos pachycarpus Hook. & Arnott (Cucurbitaceae) Hawaiian Name: 'anunu Status: Endemic

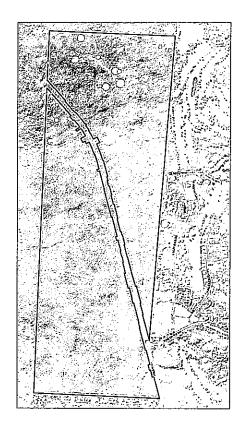
Ecological and Cultural Significance: "Widespread in herb or shrubland coastal communities, dry forest, and allen vegetation such as Lecarena or Prosopis shrubland, on coral sand and clay loam, 0-900 m, primarlly on the lower leeward slops of all the main islands, also on the Northwestern Hawailan Islands where collected from Laysan and Nihoa". (Wagner et al 1999).

were seedlings. Many adults were observed flowering and/ or fruiting. Most of the 'ānunu vines appeared to be healthy with Honua'ula Photos: Approximately 52% of mapped plants only one plant showing some signs of herbivory





Distribution and Density at Honua'ula: Six hundred and three *S. pachycarpus* were mapped in 102 locations. The size of clusters varied greatly and ranged from one to 110 plants per location. The majority of the larger clusters (> 15 individuals) were concentrated in the south and central portions of the *klawe-wiliwili* shrubland.






Botanical Survey – Wastewaterline



Botanical Survey of Alternative Wastewater Line Alignments for Honua'ula (Wailea 670), Kīhei, Maui



SWCA Environmental Consultants
201.Merchant Street Suite 1638
Honolulu, HI 96813

June 2009

Botanical Survey of Alternative Wastewater Line Alignments for Honua'ula (Wallea 670), Kihei, Maui

TABLE OF CONTENTS

1.0 INTRODUCTION
2.0 METHODS OF STUDY
3.0 RESULTS2
4.0 DISCUSSION AND RECOMMENDATIONS3
5.0 LITERATURE CITED
APPENDIX 1. LIST OF PLANTS OBSERVED ON ALTERNATIVE WASTEWATER LINE ALIGNMENTS.
LIST OF FIGURES
Figure 1. Location of the surveyed alternative wastewater conveyance routes in relation to the Honua'ula project site
Figure 2. The three (A, B and D) proposed alternative conveyance routes for carrying wastewater from Honua'ula project site to the Makena Wastewater Reclamation Facility (MWWRF) on the Makena Property
Figure 3. Location of the native plants observed during the botanical survey of the three wastewater conveyance alternatives on the Honua'ula and Makena project sites7
Figure 4. Klawe shrubland was the typical vegetation type along route 'A' (above) and the other wastewater conveyance routes 'B' and 'D'
Figure 5. Maiapilo (<i>Capparis sandwichiana</i>) (A) and uhiuhi (<i>Senna gaudiachaudii</i>) (B) adjacent to the paved road along the section where routes 'A' and 'D' ovenlap
Figure 6. Grove of willwill (<i>Erythrina sandwicensis</i>) trees along wastewater conveyance route 'B'
Figure 7. Alternative wastewater conveyance route 'D' overlooking the waste water pump station9
Figure 8. Hoary abutilon (Abutilon incanum) on route 'D'

© 2008 SWCA Environmental Consultants

1.0 INTRODUCTION

Consultants (SWCA) in August 2008 along three proposed alternative routes, for the conveyance of wastewater from the Honua'ula Project site to the Makena Wastewater Reclamation Facility This report summarizes the findings of a botanical survey conducted by SWCA Environmental of wastewater from the Honua'ula Proje located on the Makena Resort property.

Corporation conducted a feasibility study for conveyance of wastewater from Honua'ula to the existing Makena Resort Wastewater Reclamation Facility (MRWRF), for treatment and disposal. This study by R. M. Towill investigated the following four alternative wastewater conveyance Honua'ula is located in the Wallea area of Kihei, Maui (Figure 1). In April 2008, R.M. Towill outes from Honua'ula to MWWRF on the Makena property.

Alternative A – pump directly to MWWRF

Alternative B – pump to a high point and gravity flow to MWWRF Alternative C – gravity flow to MWWRF

Alternative D- gravity flow to the Makena Wastewater Pump Station (MWWPS) "MU"

difference did not allow for gravity flow from the Project Site to the MRWRF (R. M. Towill Technical Memorandum, 2008). SWCA conducted botanical surveys along the three feasible alternative routes A, B and D (Figure 2) between the Project site and MRWRF for the conveyance of wastewater and the return of treated water for non-potable re-use at Honua'ula. R. M. Towill Corporation determined that afternative C was infeasible because the elevation

The objectives of the botanical survey are;

- To identify and document the vegetation and all plant species within a 20 m-wide corridor along the three alternative wastewater line alignments;
 - To map any State or Federally listed candidate, threatened or endangered plant species, species of concern and/or rare (either locally or Statewide) plants within the study area. To recommend mitigation measures as appropriate to minimize impacts to native plants.

2.0 METHODS OF STUDY

of the three wastewater line alignments. The botanists thoroughly scanned each 5-m wide corridor and documented all plant species observed. We did not survey a portion of alternative courde 0 that runs along the southern boundary of the Honua'ula project Site, because this section was previously surveyed by SWCA in March of 2008 as part of the botanical survey for the Wallea botanists walked the transects at 5-meter intervals to cover a 20-meter wide corridor along each Portner B.S. conducted plant surveys along each of the three alternative wastewater line alignments on August 8, 2008. A Trimble GeoXT mapping-grade GPS unit preloaded with the study transects was used to guide the survey and collect point data on native plants. The Botanists Shahin Ansari Ph.D., Tiffany Thalr (M.S. candidate), Maya Legrande M.S., and Talia 670 parcel (SWCA 2008)

3.0 RESULTS

botanists observed 84 plant species, including eight native species two of which are endemic six are indigenous (Appendix 1). No federally listed threatened, endangered, or candidate plants were detected along any of the alternative wastewater line alignments. and

species, false ragweed (*Parthenium hysterophorus*), klu (*Acacia farnesiana*), sweet basil (*Ocimum basilicum*), koa haole (*Leucena leucocephala*) and tree tobacco (*Nicotiana glauca*). Common reported that the vegetation along the southern border of the Honua'ula property is Klawe-wiliwill shrubland with scattered wiliwili, anuanu (*Sicyos pachycarpus*) and alena (*Boerhavia sp.*) (Figure pallida) was the dominant canopy species along all three alternative routes (Figure 4). Some of In this survey, all remaining areas surveyed consist of klawe shrubland. Klawe (Prosopis common herbs and shrubs included golden crown beard (Verbesina enceliaides), Bidens Previous botanical surveys of Honua'ula (Char and Linney 1988, 1993, 2004; SWCA 2009)

© 2008 SWCA Environmental Consultants

Sotanical Survey of Alternative Wastewater Line Alignments for Honua'ula (Wailea 670), Kihei, Maul

grass (Cenchrus ciliaris), guinea grass (Panicum maximum), natal red top (Melinus repens) and sour grass (Digitaria grasses found across the alternative conveyance routes include buffel insularis). Alternative route 'A' extends for a length of 1940 linear m (6366 linear ft). About 753 m (2470 ft) (SWCA 2008) in the southwestern comer of the Honua'ula project site. Alternative route 'A' overlaps with route 'D' for 753 m (2470 ft) (Figure 3). Along the section where alternative routes 'A' and 'D' overlap, we found three native species, willwill (*Erythrina sandwicensis*, n=5), uhluhi (*Senna gaudichaudii*, n=1) and malapilo (*Capparis sandwichiana*, n=2). We also mapped thirtythree willwill trees at five locations towards the southern end of alternative route A (Figure 3 and of this route is adjacent to a paved road on the Makena property while the remaining 1187 m (3896 ft) runs through the klawe shrubland and parts of the golf course on the Makena property (Towill 2008) which would be located in the klawe-willwill shrubland on the Honua'ula property (SWCA 2008) in the southwestern comer of the

construction of two pump stations; pump A, and an additional pump station B (Figure 2) about 107 m (350 ft) to the east of pump A (Towill 2008). Location of pump B and the 856 m (2807 ft) Honua'ula project site which inhabits the native species of wiliwili, anuanu (*Sicyos pachycarpus*) and alena (*Boerhavia sp.*) (Figure 3). The remaining 2356 m (7731 ft) of route B passes through the kiawe shrubland vegetation and parts of the golf course greens on the Makena property (Figure 2). Botanists found 14 willwill trees along the section of route 'B' that runs along the property line between Makena and the Lokelani Resort properties (Figure 3 and 6). They also found a clump of 11 to 15 individuals of hoary abutilon on Route B near the MRWRF (Figure 3). stretch of route 'B' (Figure 2) runs through the klawe-willwill shrubland (SWCA 2009) on the Alternative route 'B' is 3212 linear m (10,538 linear ft) in length. Route 'B' would require the

m (2470 ft) of route 'D' also runs adjacent to a paved road on the Makena property. The remainder of 1274 m (4180 ft) of route 'D' runs through the kiawe shrubland and parts of the golf course before terminating at the 'MU' wastewater pump station (Figure 2 and 7), On the section of route 'D' that does not overlap with route 'A', we found one williwili tree and a clump of about 11 to 15 individuals of hoary abutilon (Abutilon Incanum) close to the wastewater treatment plant Alternative route 'D' is 2027 linear m (6650 linear ft) in length. Similar to route 'A', the initial 753 (Figure 3 and 8).

4.0 DISCUSSION AND RECOMMENDATIONS

have a major impact either on the vegetation or terrestrial ecosystems on either the Honda'ula or Makena parcels. The native species of plants found within the alternative wastewater line alignments are common throughout Maul and the other islands in the State. Ninety percent The construction and operation of any of the three alternative wastewater lines is not likely to (90%) of the plants found on all three alternative alignments are introduced species.

Only a portion of alternative Route '8' passes through the kiawe-willwili vegetation. This alternative requires the construction of two pump stations A and B, also within the kiawe-willwill vegetation. Construction of alternative Route 'A' is likely to disturb a greater number of native plant species. Alternative Route D is likely to have the least impact on the vegetation in general on the native plants in particular.

- construction. Where no alternative exists to removal of individual willwill trees, saplings can The the extent possible, as many wilwiliw trees as possible should remain undisturbed by be propagated in areas adjacent to the wastewater lines, as appropriate.
- wastewater line alignments, are host plants for the listed endangered Blackburn sphinx moth (Manduca blackburn). M. blackburni has been found on tree tobacco plants elsewhere in Kihel and within Honua'ula (SWCA 2009). To help insure against the accidental take of individual sphinx moths, a qualified wildlife biologist should first screen each tree tobacco plant, prior Non-native tree tobacco (Nicotiana glauca) trees, which occur along all three alternative any land clearing. If sphinx moths or signs of sphinx moths (frass, cut stems or leaves,

© 2009 SWCA Environmental Consultants

Botanical Survey of Alternative Wastewater Line Alignments for Honua'ula (Wailea 670), Kihel, Maul

SWCA Inc.

Honua'ula

caterpillars, pupae, or adults) are found on any tree, that tree should be marked and protected against disturbance, and the US Fish and Wildlife Service and Maui Office of the Department of Land and Natural Resources, Division of Forestry and Wildlife should be consulted.

Landscaping following construction should focus on the use of native plant species normally found on adjacent lands. Suitable species may include, 'Illma (*Sida fallax*), Ille'e (*Plumbago zeylanica*), maiablio (*Capparis sandwichlana*), uhluhi (*Sanna gaudichaudi*) and naio (*Myoporum sandwicensis*). Seeds or seedlings for these native plants may be obtained from various native plant nurseries on Maui such as Hoolawa Farms or Native Nursery LLC.

5.0 LITERATURE CITED

Evenhuis, N.L. and L.G. Eldredge, eds, 1999-2002. Records of the Hawaii Biological Survey. Bishop Museum Occasional Papers No. 58-70.

R.M. Towill Corporation, 2008. Technical Memorandum, Wailea 670 Wastewater Conveyance Alternatives Analysis and Recommendations. Prepared for Honua'ula Partners, LLC.

Staples, G. W. and D.R. Herbst. 2005. A Tropical Garden Flora. Plants Cultivated in the Hawaiian Islands and Other Tropical Places. Bishop Museum Press, Honolulu, Hawaii.

SWCA, 2009. Botanical Survey of Honua'ula / Wailea 670, Kihei, Maul. Contract report prepared for Honuauta Partners, LLC.

USFWS. 2009a. HAWAIIAN ISLANDS PLANTS: Updated April 14, 2008. Listed Species, As Designated Under the U.S. Endangered Species Act.

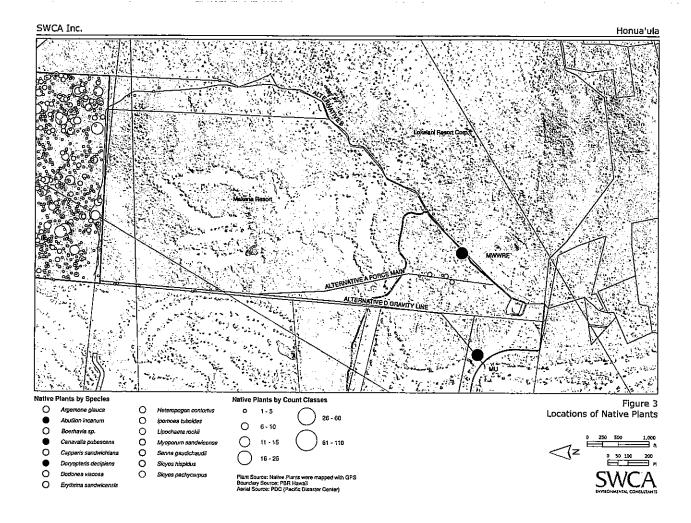
USFWS 2009b. Wildlife and plant species that are Candidates for listing as Endangered or Threatened by the U.S. Fish and Wildlife Service.

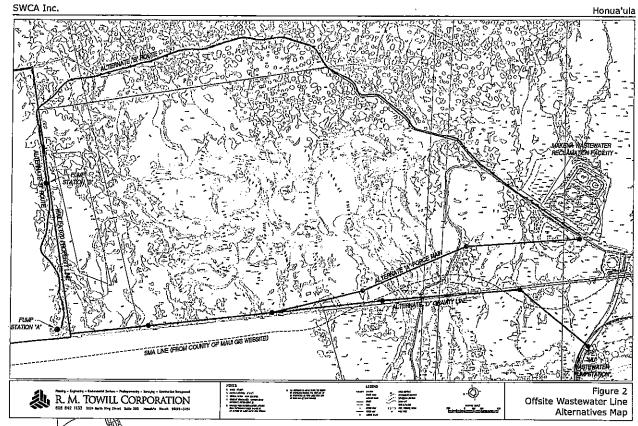
Wagner, W.L., D.R. Herbst, and S.H. Sohmer. 1999. Manual of the flowering plants of Hawaii. University of Hawaii Press and Bishop Museum Press. Honolulu.

Wagner W.L. and D.R. Herbst. 1999. Supplement to the Manual of the flowering plants of Hawaii, pg 1855-1918. In: Wagner, W. L., D. R. Herbst, and S. H. Sohmer. 1999. Manual of the flowering plants of Hawaii. University of Hawaii Press and Bishop Museum Press. Honolulu.

Location of Honua'ula Project Site Figure 0 1,000 2,000 \triangleleft z ٥ ·o ource: USGS - Makene and Pur O Kail quads; State o F C 1 ₽ Α PROJECT SITE

© 2009 SWCA Environmental Consultants







Botanical Survey of Alternative Wastewater Line Alignments for Honua'ula (Wallea 670), Kihel, Maul




Figure 4. Kiawe shrubland was the typical vegetation type along route 'A' (above) and the other wastewater conveyance routes 'B' and 'D'.



Figure 5. Malapilo (Capparis sandwichiana) (A) and uhluhi (Senna gaudiachaudii) (B) adjacent to the paved road along the section where routes 'A' and 'D' overlap.

Botanical Survey of Alternative Wastewater Line Alignments for Honua'ula (Wailea 670), Kihei, Maui




Figure 6. Grove of wiliwili (Erythrina sandwicensis) trees along wastewater conveyance route '8'.



Figure 7. Vegetation along alternative wastewater conveyance route 'D' overlooking the waste water pump station.

© 2009 SWCA Environmental Consultants

© 2009 SWCA Environmental Consultants

6

APPENDIX 1. LIST OF PLANTS OBSERVED ON ALTERNATIVE WASTEWATER LINE ALIGNMENTS.

The taxonomy and nomenclature of the flowering plants are in accordance with Wagner et al. (1999), Wagner and Herbst (1999), and Staples and Herbst (2005). Recent name changes are those recorded in the Hawaii Biological Survey series (Evenhuis and Eldredge, eds, 1999-2002). (J) indicated species presence.

The following symbols are used:

- E = endemic = native only to the Hawaiian Islands.
 I = indigenous = native to the Hawaiian Islands and elsewhere.
 X = introduced or alien = all those plants brought to the Hawaiian Islands by humans, intentionally or accidentally, after 1778.

Scientific Name	Common Name	Status	Alt B	Alt A	Alt D
AGAVACEAE					
Furcraea foetida (L.) Haw.	mauritius hemp, malina	х		1	
ALOEACEAE					
Aloe vera (L.) N.L.Burm.	aloe	х	1	1	
COMMELINACEAE					
Commelina benghalensis L.	hairy honohono, dayflower	х		1	
POACEAE					
Axonopus fissifolius (Raddi)Kuhlm.	narrow-leaved carpetgrass	х	1		
Brachiaria mutica (Forssk.) Stapf	California grass	×	,	1	
Cenchrus ciliaris L.	buffelgrass	×	1	1	7

Scientific Name	Common Name	Status	Alt B	Alt A	Alt D
Ageratum conyzoides L.	malie hohono, maile	х		1	
Bidens cynaplifolia Kunth	Spanish needle, beggartick	х	1	1	1
Bidens pilosa L.	Spanish needle	х	1	1	1
Conyza bonariensis (L.) Cronq.	hairy horseweed	х	1	1	1
Crassocephalum crepidioides(Benth.) S.Moore	crassocephalum	х		1	
Emilia fosbergii Nicolson	red pualele	х	1	1	
Lactuca serriola L.	prickly lettuce	х		1	
Parthenium hysterophorus L.	false ragweed, Santa Maria	х	1	1	1
Pluchea carolinensis (Jacq.) G.Don	sourbush	х	1	1	
Pluchea indica (L.) Less.	Indian fleabane	x		1	
Pluchea x fosbergii Coopper. &Galang	fleabane	х		1	
Sonchus oleraceus L.	pualele	х	1		
Sphagneticola trilobata (L.)Pruski	wedella	×		1	
Tridax procumbens (L.)	coat buttons	x	1	1	1
Verbesina encelioides (Cav.)Benth. & Hook	golden crown-beard	×	. 1	1	1

© 2009 SWCA Environmental Consultants

13

Botanical Survey of Alternative Wastewater Line Alignments for Honua'ula (Wailea 670), Kihei, Maul

Scientific Name	Common Name	Status	Alt B	Alt A	Alt D
Chloris barbata (L.) Sw.	swollen fingergrass	х	1	1	1
Cynodon dactylon (L.) Pers	manienie	х	1	4	
Digitaria insularis (L.) Mez exEkman	sourgrass	х	4	1	1
Melinus repens (Willd.) Zizka	natal redtop	х	1	1	1
Panicum maximum L.	guinea grass	х	1	1	
Setaria verticillata (L.) P.Beauv.	bristly foxtail, mau'u pilipili	х	1	•	1
ACANTHACEAE					
Asystasia gangetica (L.) T.Anderson	chinese violet	х		1	
AMARANTHACEAE					
Alternanthera pungens Kunth	khaki weed	х	1	1	1
Amaranthus spinosus L.	spiny amaranth	х	1		_
Amaranthus viridis L.	slender amaranth	х		1	1
ASCLEPIADACEAE					
Asclepias physocarpa (E.Mey.)Schltr.	balloon plant	х	1	1	1
ASTERACEAE					

Scientific Name	Common Name	Status	Alt B	Alt A	Alt D
Coccinea grandis (L.) Volgt	ivy gourd	х	1	1	1
Momordica charantia L.	balsam pear	х		1	
EUPHORBIACEAE			i -		
Chamaesyce hirta (L.) Millsp.	hairy spurge, garden spurge	х	1	•	1
Chamaesyce hypercifolia (L.)Millsp.	graceful spurge	х		1	
Chamaesyce hyssopifolia (L.)Small		х ./			
Euphorbia heterophylla L.	kaliko	х		1	
Ricinus communis L.	castor bean	х	1	1	1
FABACEAE					
Acacia farnesiana (L.) Willd.	klu, aroma, kolu	х	1	1	1
Chamaecrista nictitans (L.)Moench	partridge pea	×	1	1	1
Crotalaria incana L.	fuzzy rattlepod	х	1		
Crotalaria pallida Aiton	smooth rattlepod	×	1	1	
Desmanthus pernambucanus(L.) Thell.	slender or virgate mimosa	х	1	1	1
Erythrina sandwicensisO.Deg.	wiliwili	E	1		_

© 2009 SWCA Environmental Consultants

15

Botanical Survey of Alternative Wastewater Line Alignments for Honua'ula (Wailea 670), Kihei, Maui

Scientific Name	Common Name	Status	Alt B	Alt A	Alt D
Xanthlum strumarium L. var.canadense (Miller)	kikania	х	1	1	
BORAGINACEAE					
Heliotropium procumbens Mill. var. depressum (Cham.) Fosberg		×	1		
CACTACEAE					
Opuntia ficus-indica (L.) MIII.	panini	х	1	1	1
CAPPARACEAE					
Capparis sandwichlana DC.	maiapilo	E		1	
Cleome gynandra L.	wild spider flower	x	1	1	
CHENOPODIACEAE					
Atriplex semibaccata R.Br.	Australian saltbush	х	1	1	1
Chenopodium murale L.	aheahea	×	1		
CONVOLVULACEAE					
Ipomoea obscura (L.) Ker Gawl.		х	1	1	1
Merremia aegyptia (L.) Urb.	hairy merremia	×	1	1	1
CUCURBITACEAE	V = 0		-		

Scientific Name	Common Name	Status	Alt B	Alt A	Alt D
Malva parviflora L.	cheese weed	×	1	1	1
Malvastrum coromandelianum(L.) Garcke	false mallow	×	1	4	1
Sida fallax Walp.	'ilima	I	1	1	1
Sida spinosa L.	prickly sida	×	1	1	1
NYCTAGINACEAE					,
Boerhavia coccinea Mill.		х	1	1	1
PASSIFLORACEAE					
Passiflora foetida L.	love-in-a-mist	х		1	
PLUMBAGINACEAE					
Plumbago zeylanica L.	`ilie'e	I		1	
PORTULACACEAE					
Portulaca oleracea L.	pigweed	х	4	1	1
SOLANACEAE					
Datura stramonium L.	jimson weed	х	*		
Nicandra physalodes (L.)Gaertn.	apple of Peru	х		1	

© 2009 SWCA Environmental Consultants

17

Botanical Survey of Alternative Wastewater Line Alignments for Honua'ula (Wailea 670), Kīhei, Maul

Scientific Name	Common Name	Status	Alt B	Alt A	Alt D
Indigofera suffritocosa Mill.	inike	x	1	1	1
Leucaena leucocephala (Lam.) de Wit	koa haole	×	1	1	1
Macroptilium lathyroides (L.)Urb.	wild bean	x	1	1	
Pithecellobium dulce (Roxb.)Benth.	opiuma	x		1	
Prosopis pallida (Humb. &Bonpl. Ex Willd.) Kunth	kiawe, algaroba	х	1	1	1
Samanea saman (Jacq.) Merr.	monkeypod	×		1	
Senna occidentalis (L.) Link	coffee senna	х		1	
Senna gaudichaudii (Hook. &Arn.) H.S.Irwin & Barneby	kolomona, uhiuhi	I	•	1	
LAMIACEAE					
Hyptis pectinata (L.) Poit.	comb hyptis	×	1		
Leonotis nepetifolia (L.) R.Br.	lion's ear	х	1	1	1
Ocimum basilicum L.	sweet basil	х	1	1	1
MALVACEAE					
Abutilon grandifolium (Willd.)Sweet	hairy abutilon	х		1	1
Abutilon incanum (Link.)Sweet	hoary abutilon	I	1	1	1

Botanical Survey of Alternative Wastewater Line Alignments for Honua'ula (Wallea 670), Kihel, Maui

Scientific Name	Common Name	Status	Alt B	Alt A	Alt D
Nicotiana glauca R.C. Graham	tree tobacco	х	1	1	1
Solanum americanum Mill.	glossy nightshade, popolo	r		1	
Solanum lycopersicum L. var.cerasiforme (Dunal)Spooner, G.J. Anderson &R.K. Jansen	cherry tomato	х	1	1	1
Solanum seaforthianumAndrews		х	1	1	
STERCULIACEAE					
Waltheria indica L.	`uhaloa	I	1	1	-
TILIACEAE					
Triumfetta semitriloba Jacq.	Sacramento bur	х	1	1	1
Verbenaceae					
Lantana camara L.	lākana	х	1	1	



Botanical and Wildlife Survey – Waterline



Terrestrial Flora and Fauna Survey

Proposed Honua'ula (Wailea 670) Water System Kihei, Maui, Hawai'i

Prepared for

Honua`ula Partners, LLC 381 Huku Lii Place, Suite 202 Kihei, Maui 96753

Prepared by

SWCA Environmental Consultants 201 Merchant Street, Suite 2310 Honolulu, HI 96813

December 2010

Terrestrial Flora and Fauna Survey of the Honua'ula (Wailea 670) Water System

TABLE OF CONTENTS

1.0 INTRODUCTION	. 1
2.0 DESCRIPTION OF THE SURVEY AREA	. 1
3.0 PREVIOUS STUDIES	. 4
4.0 SWCA SURVEY METHODS	. 4
4.1 Flora	
5.0 FINDINGS	. 5
5.1 Flora	
5.0 CONCLUSIONS AND RECOMMENDATIONS	. 8
7.0 LITERATURE CITED	10
APPENDIX 1: List of Plant Species Observed	12
LIST OF FIGURES	
Figure 1. Vicinity Map. Figure 2. Honua'ula Water System Survey Area Figure 3. View of the drought stricken kiawe-buffelgrass (<i>Prosopis pallida-Cenchrus ciliaris</i>) grassland in the well field portion of the survey area Figure 4. View of kiawe trees (<i>Prosopis pallida</i>) and sparse buffelgrass (<i>Cenchrus ciliaris</i>) cover near the Maui Meadows subdivision along the proposed distribution line.	. 3 d . 7
LIST OF TABLES	
Table 1. Relative abundance of birds obcopyed during point counts	0

© 2010 SWCA Environmental Consultants

1.0 INTRODUCTION

In August 2010, SWCA Environmental Consultants (SWCA) was tasked by Honua'ula Partners, LLC to conduct a terrestrial flora and fauna survey for a proposed conveyance system to provide both potable and non-potable water for the proposed Honua'ula project. The survey was conducted in support of an Environmental Impact Statement (EIS) being prepared by PBR Hawaii & Associates, Inc. (PBR Hawaii), in compliance with Chapter 343 Hawaii Revised Statutes (HRS) and Habitat Conservation Plan (HCP) being prepared by SWCA under Section 10 of the Endangered Species Act (ESA) for the proposed Honua'ula project.

Honua'ula is a master-planned, mixed-residential community encompassing a rectangular area of 271 hectares (ha) or 670 acres (ac) east of, and adjacent to, the existing Wailea Resort in Kihei, Maui (Figure 1). It is bounded by the Maui Meadows subdivision to the north, the Makena Golf Course to the south, the Wailea Golf Course to the west, and the 'Ulupalakua Ranch to the east.

The offsite components of the proposed private water system consist of: 1) brackish water wells within the subject well field; 2) one potable water storage tank and one non-potable water tank located mauka of the project area; and 3) waterlines to convey brackish water from the wells to the project area and the mauka tanks and then back to the project area. Water treatment and storage facilities and waterlines for the proposed water system also occur within the Honua'ula project area (PBR Hawaii 2010).

This report summarizes the findings of a terrestrial flora and fauna survey conducted by SWCA biologists Ling Ong, Ph.D., Shahin Ansari, Ph.D., Jaap Eijzenga, M.S., Tiffany Thair, M.S. candidate, and Ryan Taira, B.A. between August 30 and September 1, 2010 and on November 23, 2010. The survey area is shown in Figure 2. The objectives of the survey were:

- To identify and document the presence and relative abundance of all plant species which occur within the survey area;
- To provide a general description of the vegetation in the survey area;
- 3. To identify and document the presence and relative abundance (as appropriate) of bird, mammal, amphibian, reptile, and invertebrate macrofauna which occur within the survey area;
- Identify and map any State- or Federally listed candidate, threatened, or endangered species, species of concern and/or rare (either locally or State-wide) species found or known to occur at the survey area.

2.0 DESCRIPTION OF THE SURVEY AREA

The survey area is located on the lower slopes of Haleakalā in the Kīhei-Mākena region on the leeward side of East Maui (Figure 1). The climate in the region is generally dry with an average annual rainfall ranging from 178 to 761 mm (7.01-29.97 inches) and an annual average temperature of about $76^{\circ}F$ (County of Maui 2008). The survey area can be divided into two distinct areas: 1) the well field; and 2) the water distribution line/tanks (Figure 2).

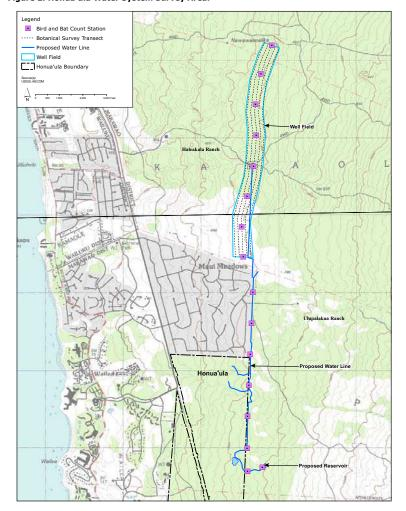
The well field is a rectangular area located on agricultural land owned by Haleakalā Ranch immediately north of the Maui Meadows subdivision and 4 km (2.5 mi) to the north of Honua'ula. The area is designated for well development for Honua'ula. The general topography of the well field is characterized as relatively flat to gently sloping westerly toward the ocean. Soils are primarily characterized as Keawakapu Extremely Stony Silty Clay Loam, 3 to 25% slopes, with a small area of Very Stony Land in the north (Foote et al. 1972). The substrate of the well field is primarily rocky. Several small drainage gulches, characterized by patches of exposed bedrock, transverse portions of the field; however, these intermittent gulches likely only carry water for a short time following intense rainfall events. Most of the field is underlain by 'a'ā and pāhoehoe lava flows ranging from 140,000 to 950,000 years old. A younger flow, between 13,000 and 30,000 years old, crosses the northern portion of the field (Sherrod et al. 2007). The younger flows have not undergone as extensive weathering and are characterized by a rough surface composed of broken 'a'ā lava. Numerous jeep roads cross over the area.

Figure 1. Vicinity Map.



© 2010 SWCA Environmental Consultants 1 © 2010 SWCA Environmental Consultants

Figure 2. Honua'ula Water System Survey Area.



The proposed water distribution line is located along the eastern (mauka) boundary of the Maui Meadows subdivision and proposed Honua'ula project and adjacent areas within lands owned by 'Ulupalakua Ranch. A 9 m (30 ft) wide easement exists for the distribution line. It is anticipated that all construction related impacts would be confined to the easement; thus, our survey area for the distribution line is roughly 9 m wide. Two proposed offsite water storage tanks are located mauka of the distribution line at approximately 247 m (810 ft) elevation (PBR Hawaii 2010; Wilson Okamoto Corporation 2010). SWCA surveyed an area of approximately 0.25 ha (0.61 ac) for the tanks. SWCA also surveyed a 7 m (24 ft) wide and 229 m (750 ft) long area connecting the waterline from the Honua'ula property line to the offsite tanks.

This portion of the survey area is primarily flat, but slopes seaward near the proposed water tanks and slightly slopes seaward toward the adjacent residences. Soils are defined entirely as Keawakapu Extremely Stony Silty Clay Loam, 3 to 25% slopes (Foote et al. 1972). The majority of this area is underlain by 'a'ā and pāhoehoe lava flows ranging from 140,000 to 950,000 years old. A portion is underlain by a younger 'a'ā flow between 55,000 and 140,000 years old (Sherrod et al. 2007). The landscape and vegetation in the area has been historically influenced by military training activities (WWII), invasion by non-native plants species, cattle grazing, grazing by feral ungulates, residential development, and fires (SWCA 2010a).

Several components of the water system occur within the proposed Honua'ula project area including one potable water tank, one non-potable water tank, a reverse osmosis plant, two brackish water wells, and portions of the distribution line. The flora and fauna of the Honua'ula property were already surveyed by SWCA in 2008 (SWCA 2010a, 2010b).

3.0 PREVIOUS STUDIES

Various flora and fauna surveys have been conducted within the nearby Honua'ula property (Char and Linney 1988; Char 1993, 2004; Bruner 1988, 1993 and 2004; and SWCA 2006, 2009a, 2009b, 2010a and 2010b; Altenberg 2007); however, none have been conducted specifically within the areas where the offsite components of the water system are proposed.

As mentioned above, some of the components of the water system fall within the boundaries of the Honua'ula property. Three distinct vegetation types are found within Honua'ula: kiawe-buffelgrass (*Prosopis pallida-Cenchrus ciliaris*) grassland, gulch vegetation, and mixed kiawe-wiliwili (*Prosopis pallida-Erythrina sandwicensis*) shrubland (SWCA 2010a). All of the proposed onsite components of the water system occur within the kiawe-buffelgrass grassland of the Honua'ula property. During SWCA's botanical survey of the project area in March and May 2008, no native plant species were identified within the footprint of the water system components within the Honua'ula property.

No Blackburn's sphinx moths (*Manduca blackburni*), caterpillars or signs were observed within the footprint of the water system components on the Honua'ula property by SWCA (2010b) or Bruner (1988, 1993 and 2004). SWCA biologists observed a single endangered Hawaiian hoary bat (*Lasiurus cinereus semotus*) flying seaward over the property at the southern boundary (SWCA 2010b). Sixteen species of introduced birds and one native bird, the pueo (*Asio flammeus sandwichensis*), have also been seen at Honua'ula (SWCA 2010b). Prior surveys of the same parcel by Bruner (1988, 1993 and 2004) documented similar non-native avian species. Bruner (1988, 1994 and 2004) did not find pueo or the endangered Hawaiian hoary bat.

4.0 SWCA SURVEY METHODS

4.1 Flora

SWCA biologists initially conducted a literature review of available scientific and technical literature regarding natural resources within the vicinity of the survey area. A pedestrian survey of the area was conducted on August 31, September 1, and November 23, 2010. A Trimble GeoXT mapping-grade GPS unit preloaded with the study transects was used to guide the survey and collect point data on rare native plants (Figure 2). The SWCA botanists walked transects at 50 m (164 ft) intervals. Each botanist thoroughly scanned roughly 25 m (82 ft) on both sides of each transect and documented all plant species observed. Due to the exceptionally dry conditions in the survey area, the biologists

conducted more intensive searches of gullies, overhangs, steep slopes, shaded sites, and other areas most likely to support vegetation.

All plant species observed within the survey area were documented and notes were made on their abundance and distribution, community structure, and disturbances. Plants were identified in the field wherever possible. Plants which could not be positively identified were collected for later determination in the herbarium and for comparison with the most recent taxonomic literature.

Plants recorded during the survey are indicative of the season and environmental conditions at the time of the survey. This survey was conducted during an extensive drought period, which can mask the presence or identification of plant species known to occur in similar habitats within the region. It is possible that additional surveys conducted at a different time of the year, or after a significant rain event, would result in variations in the species and abundances of plants observed due to species present in the seed bank or dispersal from adjacent areas.

4.2 Fauna

SWCA wildlife biologists conducted avian point count surveys on August 31, September 1, and November 23, 2010. Sixteen point count stations were placed within the study area (Figure 2). The location of the observer at each point count site was established in the field with a hand-held GPS receiver. Field observations of birds were recorded using 10×50 binoculars with a 6.5 degree field of vision. The observer also listened for avian vocalizations. The relative densities of species were estimated using eight-minute 100 m (328 ft) radius point counts (Lynch 1995) during peak bird activity periods (0600–1100, 1600–1900) to maximize the likelihood of detecting birds during the survey. Birds observed between count stations were also noted. Mammals, reptiles, amphibians, insects, and other invertebrates seen or heard during the point count surveys or between count stations were also documented.

SWCA biologists conducted evening surveys for the endangered Hawaiian hoary bat (*Lasiurus cinereus semotus*). Surveys were conducted on the evenings of August 30 and 31, and November 23, 2010 (between 1800 and 0000). The same point count stations for the avian fauna survey were used and each count station was sampled for eight minutes. These surveys were conducted under ideal weather conditions using night vision goggles (Morovison PVS-7 Ultra) during count stations surveyed after twilight. The detection distance for bats using night vision goggles was estimated to be 30 m (98 ft) radius at each point count station.

Surveys for the endangered Blackburn's sphinx moth (Manduca blackburni) were conducted by inspecting non-native tree tobacco plants (Nicotiana glauca) encountered in the survey area. This species is a host plant used by the various life stages of Blackburn's sphinx moths. Leaves and stems were examined carefully for the presence or sign of moths, including frass (fecal matter), cut stems and leaves, and eggs. Normally, caterpillars and sign are expected to be more abundant in November to December following periods of heavy rainfall (USFWS 2005).

5.0 FINDINGS

5.1 Flora

Thirty (30) plant species were recorded within the survey area, none of which are listed as threatened, endangered, or candidate endangered species or rare native Hawaiian plant species by the Federal or State governments. Six of these species (or 20% of the total species) are native to the Hawaiian Islands: willwill (Erythrina sandwicensis), 'uhaloa (Waltheria indica), pili grass (Heteropogon contortus), 'iwa'iwa (Doryopteris decipiens), pua kala (Argemone glauca), and 'ilie'e (Plumbago zeylanica). Of these, only wiliwili, 'iwa'iwa, and pua kala are endemic, or found only in the Hawaiian Islands (Wagner et al. 1999; Palmer 2003). A list of all plant species observed by SWCA biologists within the survey area is included in Appendix 1 of this report.

The vegetation in the well field portion of the survey area is characterized as kiawe-buffelgrass (*Prosopis pallida-Cenchrus ciliaris*) grassland. The kiawe trees range from 4.5 to 8 m (15-26 ft) tall with sparse buffelgrass cover in the understory due to dry conditions and grazing by unpulates (Figure

3). Guinea grass (*Urochloa maxima*) and tree tobacco (*Nicotiana glauca*) are scattered throughout the field, and 'uhaloa is present on some of the rocky outcrops. A small willwill grove, consisting of six trees, occurs in the northeastern portion of the well field. As mentioned in Section 4 above, most of the vegetation in the well field was extremely dry or dead during the survey due to prolonged drought conditions in southeast Maui. Extensive grazing has also disturbed the vegetation in the area.

The waterline/tanks portion of the survey area supports vegetation similar to that found in the well field. Kiawe trees are abundant in the canopy and buffelgrass is sparsely present in the understory (Figure 4). Several ornamental species are growing over the fence line from the adjacent subdivision such as *Plumbago auriculata* and coconut (*Cocos nucifera*). Other non-native weedy trees isolated throughout the distribution line area include koa haole (*Leucaena leucocephala*), African tulip tree (*Spathodea campanulata*), and chinaberry (*Melia azedarach*).

5.2 Fauna

No State- or Federally listed threatened, endangered, or candidate bird, mammal, or insect species were observed during our survey. None of the fauna recorded by SWCA biologists during the survey are native to the Hawaiian Islands. Fifteen introduced bird species and a single migratory visiting bird species were recorded during the survey. Zebra doves (Geopelia striata) were notably the most abundant during the survey. Grey francolin (Francolinus pondicerianus), common myna (Acridotheres tristis), Japanese white-eye (Zosterops japonicus), and African silverbill (Lonchura cantans) were also common. All of these species are common to the main Hawaiian Islands, particularly in urban or disturbed areas (HAS 2005). The migratory Pacific golden-plover (Pluvialis fulva) or kolea was also heard during the survey. Several additional non-naturalized birds were also heard near the Maui Meadows subdivision including blue macaw (Cyanopsitta spixii), African grey parrot (Psittacus erithacus), and salmon-crested cockatoo (Cacatua moluccensis). The relative abundance of observed bird species is shown in Table 1.

The avian diversity and abundance in the survey area is low, possibly due to the prolonged drought in the area. Based on observations at similar habitats at the nearby Honua'ula project area under normal rainfall conditions, other birds that may occur in the area include Erckel's francolin (*Francolinus erckelli*), nutmeg manikin (*Lonchura punctulata*), and chestnut munia (*Lonchura atricapilla*). The native Hawaiian short-eared owl (*Asio flammeus sandwichensis*) and the introduced barn owl (*Tyto alba*) may also be expected to be in the area based upon previous surveys of adjacent lands (SWCA 2010b).

The endangered Hawaiian hoary bat (*Lasiurus cinereus semotus*) was not seen during the three evenings. The only living mammals observed during the survey were mice (*Mus domesticus*), dogs (*Canis lupus familiaris*), mongoose (*Herpestes javanicus*), and axis deer (*Axis axis*). Skeletal remains of six cows (*Bos taurus*), and several deer were seen in the well field. Deer and cow droppings were reported from both areas. Although not observed, it is likely that non-native rats (*Rattus* spp.), and feral cats (*Felis catus*) also occur in the area.

There are no native reptiles or amphibians in Hawai'i (McKeown 1996). During the survey, geckos (Family: Gekkonidae) were heard, but not seen.

Neither adult nor larval endangered Blackburn sphinx moths (*Manduca blackburni*) were observed by SWCA biologists during the survey. Despite the presence of the tree tobacco (*Nicotiana glauca*), a non-native larval host plant, no sign of the Blackburn sphinx moth (e.g., cut stems and leaves, frass and eggs) was observed. Other insects and invertebrates observed in the survey area include the carpenter bee (*Xylocopa sonorina*), moths (Order: Lepidoptera), including a large number of koa haole moths (*Macaria abydata*) and dragonflies (Order: Odonata).



Figure 3. View of the drought stricken kiawe-buffelgrass (Prosopis pallida-Cenchrus ciliaris) grassland in the well field portion of the survey area.



Figure 4. View of kiawe trees (Prosopis pallida) and sparse buffelgrass (Cenchrus ciliaris) cover near the Maui Meadows subdivision along the proposed distribution line.

Table 1. Relative abundance of birds observed during point counts.

Species Name	Common Name(s)	Status	Birds per point count (n=16)	Abundance Rank
ARDEIDAE				
Bulbulcus ibis	Cattle egret	Х	0.06	10
PHASIANIDAE				
Francolinus francolinus	Black francolin	X	0.06	10
Francolinus pondicerianus	Grey francolin	X	1.94	2
CHARADRIIDAE				
Pluvialis fulva	Pacific golden-plover	V	*	*
COLUMBIDAE				
Geopelia striata	Zebra dove	X	4.63	1
Streptopelia chinensis	Spotted dove	X	0.87	6
Zenaida macroura	Mourning dove	Х	0.063	10
ZOSTEROPIDAE				
Zosterops japonicus	Japanese white-eye	X	1.19	4
MIMIDAE				
Mimus polyglottos	Northern mockingbird	Х	0.13	9
STURNIDAE				
Acridotheres tristis	Common myna	Х	1.56	3
EMBERIZIDAE				
Cardiinalis cardinalis	Northern cardinal	X	0.50	7
Paroaria coronata	Red-crested cardinal	Х	0.13	9
FRINGILLIDAE				
Carpodacus mexicanus	House finch	Х	0.50	7
PASSERIDAE				
Padda oryzivora	Java sparrow	X	0.13	9
Passer domesticus	House sparrow	X	0.31	8
Lonchura cantans	African silverbill	X	0.94	5
Unknown			1.50	

6.0 CONCLUSIONS AND RECOMMENDATIONS

No Federal or State candidate, proposed or listed threatened or endangered species were observed or previously reported to be within the proposed well field, waterline, or tank areas. The majority of the species observed in the proposed water system area (80% of the flora and over 95% of the birds and mammals) are introduced to the Hawaiian Islands. Most of the native plants observed during the survey are commonly found throughout Maui and the main Hawaiian Islands. Of the native plants in the survey area, only wiliwili has a limited distribution throughout the Hawaiian Islands. It remains locally common in southeastern Maui. The only native bird species recorded during the survey - the

X = non-native/introduced to the Hawaiian Islands.

V = visitor; seasonally present in the Hawaiian Islands.

Pacific golden-plover - is abundant throughout Hawai'i and uses a variety of habitats including mudflats, lawns and rooftops (HAS 2005).

As stated above, this survey was conducted during an extensive drought period, which can possibly mask the presence or identification of plant species known to occur in similar habitats within the region. It is possible that additional surveys conducted at a different time of the year or after a significant rain event would result in variations in the species and abundances of plants observed due to species present in the seed bank or dispersal from adjacent areas. Patches of native plants [e.g., wiliwili (*Erythrina sandwicensis*) and maiapilo (*Capparis sandwichiana*)] do occur in the vicinity of the well field in the adjacent younger lava flows.

Based on findings of this survey and the results of prior flora and fauna surveys within the Honua'ula project area, no intact native ecosystems are expected to be impacted by the proposed well development and waterline transmission work associated with the Honua'ula development. Furthermore, given that the survey area has been highly altered by human activity and lacks any native species or habitats of special concern, the proposed work is not expected to result in any significant adverse impact on the flora or fauna in this part of Maui.

Wiliwili trees throughout Maui were damaged or destroyed during the statewide outbreak of the invasive gall wasp (Quadrastichus erythrinae). Protecting local surviving wiliwili tress will contribute to enhancing the island-wide population of this endemic species. It is recommended that during construction of the water system the wiliwili trees located in the northern portion of the well field and within the proposed waterline be avoided to the maximum extent possible.

If non-native tree tobacco plants need to be removed or disturbed while conducting the proposed work, the plants should first be surveyed by a qualified biologist for the presence of Blackburn's sphinx moth eggs, larvae, or "signs" indicating the possibility of pupating larvae (frass, chewed stems or other browsing characteristic of Blackburn's sphinx moth on tree tobacco plants). If the tree tobacco plant is entirely herbaceous (such as a small un-branched young plant), and there are no Blackburn's sphinx moth eggs, larvae, or signs indicating the possibility of pupating larvae, the plant may be removed by the roots. If Blackburn's sphinx moth eggs, larvae, or "signs" indicating the possibility of pupating larvae (such as frass, chewed stems or other browsing characteristic of Blackburn's sphinx moth on the plant) are observed, the USFWS recommends that the plant not be removed until the plants are free of Blackburn's sphinx moth eggs and larvae. Then the following steps should be taken to minimize potential impacts to Blackburn's sphinx moth individuals:

- If the plant is woody and there are no Blackburn's sphinx moth eggs, larvae, or signs
 indicating the possibility of pupating larvae (such as frass, chewed stems or other browsing
 characteristic of Blackburn's sphinx moth on the plant), the above-ground portion of the plant
 may be cut off and removed.
- If the plant has developed woody structure, it is possible that the signs of Blackburn's sphinx moth foraging have been shed and that root disturbance could disode larvae. Therefore, the soil and plant roots should be left undisturbed for a one-year period. A 10 m (33 ft) buffer should be established around the woody host plant to prevent disturbance to any pupating larvae which may be in the ground in the area around the plant. Cut stems should be maintained to be free of re-growth (by either carefully painting herbicide on the cut stem or frequent hand clipping) to prevent leaf growth and potential use by the moth. After one year, the plant roots may be removed. Because Blackburn's sphinx moth larvae burrow into the substrate near host plants and may remain in a state of torpor for up to a year before emerging from the soil (USFWS 2005), soil disturbance at the base of the tobacco plants may harm Blackburn's sphinx moth larvae. The one-year period will ensure any larvae pupating in the soil will have pupated and emerged from soil prior to disturbance of the plant or soil.

During construction of the wells, waterline, and storage tanks, care should be taken to minimize the introduction of new weeds into the area. All vehicles, entering or leaving the construction site should be thoroughly cleaned (preferably pressure washed). If landscaping is included as part of the proposed water system, native plants should be employed to the maximum extent practicable. If native plants do not meet landscaping objectives, plants with a low risk of becoming invasive may be substituted.

© 2010 SWCA Environmental Consultants 9 © 2010 SWCA Environmental Consultants

Additional information can be gleaned from the following websites for use in selecting appropriate native species for landscaping: Native Plants Hawai'i (http://nativeplants.hawaii.edu/); Pacific Island Ecosystems at Risk (http://www.hear.org/Pier); and Weed Risk Assessments for Hawai'i and Pacific Islands (http://www.hpwra.org/).

7.0 LITERATURE CITED

- Altenberg, L. 2007. Remnant Wiliwili forest habitat at Wailea 670, Maui, Hawaii. Available at: http://dynamics.org/Altenberg/PROJECTS/MAUI/WAILEA_670/. Accessed October 16, 2010.
- American Ornithologists' Union (AOU). 2005. List of The 2,037 Bird Species (With Scientific and English Names) Known From The A.O.U. Checklist Area. 55 pp.
- Bruner, P.L. 1988. Survey of the avifauna and feral mammals at Makena 700 property, Makena, Maui.

 Contract report prepared for PBR Hawaii.
- ——. 1993. Faunal (bird and mammal) survey of Wailea Ranch (Maui Wailea 670), Maui. Contract report prepared for PBR Hawaii.
- 2004. Avifaunal and feral mammal field survey of Wailea 670, Maui. Contract report prepared for PBR Hawaii.
- Char, W.P. 1993. Wailea Ranch (Maui Wailea 670) Botanical Survey Update, letter report dated 19 July 1993 to D. Hulse, PBR Hawaii.
- 2004. Wailea 670 Property Botanical Resources Update, letter report dated 30 August 2004 to Charles Jencks, Wailea 670 Associates.
- Char, W.P., and G.K. Linney. 1988. Botanical Survey Maui Wailea 670 Project Wailea, Makawao District. Island of Maui. Contract report prepared for PBR Hawaii.
- County of Maui. 2008. Maui County Data Book 2008. Available at: http://www.hbrl-sbdc.org/mcdb/2008/01%20TTOC.pdf. Accessed September 16, 2010.
- Evenhuis, N.L. and L.G. Eldredge (eds.). 1999-2002. Records of the Hawaii Biological Survey. *Bishop Museum Occasional Papers* No. 58-70.
- Foote, D.E., E.L. Hill, S. Nakamura, and F. Stephens. 1972. Soil Survey of the Islands of Kaua'i, O'ahu, Maui, Moloka'i, and Lāna'i, State of Hawai'i. U.S. Department of Agriculture, Soil Conservation Service
- HAS (Hawaii Audubon Society). 2005. Hawaii's Birds, 6th Edition. Honolulu, Hawaii. 141 pp.
- Lynch, J.F. 1995. Effects of point count duration, time-of-day, and aural stimuli on detectability of migratory and resident bird species in Quintana Roo, Mexico. USDA Forest Service General Technical Report PSW-GTR-149.
- McKeown, S. 1996. A field guide to reptiles and amphibians in the Hawaiian Islands. Los Osos, CA.: Diamond Head Publishing.
- Palmer, D.D. 2003. Hawai'i's Ferns and Fern Allies. Honolulu: University of Hawai'i Press.
- PBR Hawaii. 2010. Honua'ula Draft Environmental Impact Statement. Prepared for Maui Planning Department/Maui Planning Commission.
- Sherrod, D.R., J.M. Sinton, S.E. Watkins, and K.M. Brunt. 2007. Geological Map of the State of Hawai'i. U.S. Geological Survey Open-File Report 2007-1089, Version 1.0. http://pubs.usgs.gov/of/2007/1089/Maui_2007.pdf.

10

2010 SWCA Environmental Consultants

Aloe vera (L.) Burm.f.

aloe

Aloeaceae

Rare

Doryopteris decipiens (Hook.) J. MONOCOTS Scientific Name Sm Hawaiian, Common Name(s) Status Field

Abundance

Dist/Tank

Terrestrial Flora and Fauna Survey of the Honua'ula (Wailea 670) Water

APPENDIX 1: List of Plant Species Observed

The following charvey area in Ferns, Monocottand Herbst (200 Hawaii Biologica checklist is an inventory of all the plant species observed by SWCA biologists at the proposed Honua'ula private water system is the inventory of all the plant names are arranged alphabetically by family and then by species into three groups:

ns d	ns, Monocots, and Dicots. The taxonomy and nomenclature of the flowering plants are in accordance with Wagner et al. (1999), Wagner Herbst (2003), and Staples and Herbst (2005). Fern taxonomy follows Palmer (2003). Recent name changes are those recorded in the wall Biological Survey series (Evenhuis and Eldredge 1999-2002).
tus:	S:
	$\label{eq:endemic} E = \text{endemic} = \text{native only to the Hawaiian Islands}.$ $I = \text{indigenous} = \text{native to the Hawaiian Islands and elsewhere}.$
	 P = Polynesian = introduced by Polynesians. X = introduced/ alien = all those plants brought to the Hawaiian Islands by humans, intentionally or accidentally, after Western contact (Cook's arrival in the islands in 1778).
5	undance Location: Field = Proposed well field on Haleakalā Ranch land. Dist/Tank = Proposed distribution line and tanks on 'Ulupalakua Ranch land.
a	lative Site Abundance: Abundant = forming a major part of the vegetation within the survey area.
	Common = widely scattered throughout the area or locally abundant within a portion of the area. Uncommon = scattered sparsely throughout the area or occurring in a few small patches. Rare = only a few isolated individuals within the survey area.

Abu

11

Staples, G.W., and D.R. Herbst. 2005. A Tropical Garden Flora: Plants Cultivated in the Hawaiian Islands And Other Tropical Places. Honolulu: Bishop Museum Press. SWCA (Environmental Consultants). 2006. Draft conservation and stewardship plan, Honua'ula/ Wailea 670, Kihei, Maui, Contract report prepared for WCPT/GW Land Associates, LLC, May -. 2009a. Botanical survey of Honua'ula (Wailea 670), Kīhei, Maui. Contract report prepared for Honua'ula Partners, LLC. March 2009. -. 2009b. Wildlife survey of Honua'ula (Wailea 670), Kīhei, Maui. Contract report prepared for Honua'ula Partners, LLC. March 2009. 2010a. Botanical Survey of Honua'ula/Wailea 670, Kihei, Maui. Contract report prepared for Honua'ula Partners, LLC. Updated January 2010. -. 2010b. Wildlife Survey of Honua'ula/Wailea 670, Kihei, Maui. Contract report prepared for Honua'ula Partners, LLC. Updated February 2010. . 2010c. Honua'ula/Wailea 670 Conservation & Stewardship Plan, Kihei, Maui. Contract report prepared for Honua'ula Partners, LLC. USFWS (U.S. Fish and Wildlife Service). 2005. Recovery plan for the Blackburn's sphinx moth (Manduca blackburni). Portland, OR. Wagner, W.L., D.R. Herbst, and S.H. Sohmer. 1999. Manual of the flowering plants of Hawaii. Honolulu: University of Hawaii Press and Bishop Museum Press.

Wagner, W.L., and D.R. Herbst, 2003, Supplement to the Manual of the Flowering Plants of Hawaii.

Wilson Okamoto Corporation. 2010. Preliminary Engineering Report, Honua'ula, Wailea, Maui. Appendix P of the Honua'ula Draft Environmental Impact Statement. Prepared for Honua'ula

http://botany.si.edu/pacificislandbiodiversity/hawaiianflora/ManualSupplement3.pdf. Accessed

Version 3.1 (12 Dec 2003). Available online at:

September 17, 2010.

© 2010 SWCA Environmental Consultants

Partners, LLC.

Terrestrial Flora and Fauna Survey of the Honua'ula (Wailea 670) Water System

Scientific Name	Hawaiian, Common Name(s)	Status	Abundance	
			Field	Dist/Tank
Arecaceae				
Cocos nucifera L.	niu, ololani, coconut	Р		Rare
Poaceae				
Cenchrus ciliaris L.	buffelgrass	х	Abundant	Abundant
Heteropogon contortus (L.) P.Beauv. ex Roem. & Schult.	pili, lule	Ī	Rare	Rare
Urochloa maxima (Jacq.) R.D. Webster	Guinea grass	X	Uncommon	Uncommon
DICOTS				
Asclepiadaceae				
Calotropis gigantea (L.) W.T.Aiton	crownflower, giant milkweed	Х	Rare	
Tridax procumbens L.	coat buttons	Х		Rare
Asteraceae				
Senecio madagascariensis Poiret	fireweed	Х		Rare
Verbesina encelioides (Cav.) Benth. & Hook	golden crown beard	Х		Rare
Bignoniaceae				
Spathodea campanulata P.Beauv.	African tulip tree	Х		Rare
Cactaceae				
Opuntia ficus-indica (L.) Mill.	panini	Х		Rare
Pilocereus royenii (L.) Byles & Rowley	Royen's tree cactus	Х		Rare
Cucurbitaceae				
Momordica charantia L.	balsam pear, bitter melon	Х		Rare
Euphorbiaceae				
Chamaesyce hypercifolia (L.) Millsp.	graceful spurge	Х	Rare	Rare

© 2010 SWCA Environmental Consultants

13

Terrestrial Flora and Fauna Survey of the Honua'ula (Wailea 670) Water System

Scientific Name		Status	Abı	Abundance	
	Hawaiian, Common Name(s)		Field	Dist/Tank	
Fabaceae					
Erythrina sandwicensis O.Deg.	wiliwili	Е	Rare	Rare	
Indigofera suffritocosa Mill.	iniko	Х	Rare		
Leucaena leucocephala (Lam.) de Wit	koa haole	Х	Uncommon	Uncommon	
Macroptilium lathyroides (L.) Urb.	wild bean, cow pea	Х		Rare	
Prosopis pallida (Humb. & Bonpl. Ex Willd.) Kunth	kiawe	Х	Abundant	Abundant	
Lamiaceae					
Leonotis nepetifolia (L.) R.Br.	lion's ear	Χ		Rare	
Malvaceae					
Abutilon grandifolium (Willd.) Sweet	hairy abutilon, ma'o	Х	Rare	Rare	
Malvastrum coromandelianum (L.) Garcke	false mallow	Х		Rare	
Meliaceae					
Melia azedarach L.	chinaberry, pride-of-India	Х		Rare	
Papavaraceae					
Argemone glauca (Nutt. Ex Prain (Pope)	pua kala	E	Rare		
Plumbaginaceae					
Plumbago auriculata Lam.		Х		Rare	
Plumbago zeylanica L.	'ilie'e	I	Rare		
Solanaceae					
Nicotiana glauca R.C. Graham	tree tobacco	Х	Uncommon		
Sterculiaceae					
Waltheria indica L.	`uhaloa	I	Uncommon	Rare	
Verbenaceae					
Lantana camara L.	Sacramento bur	Х	Rare	Rare	